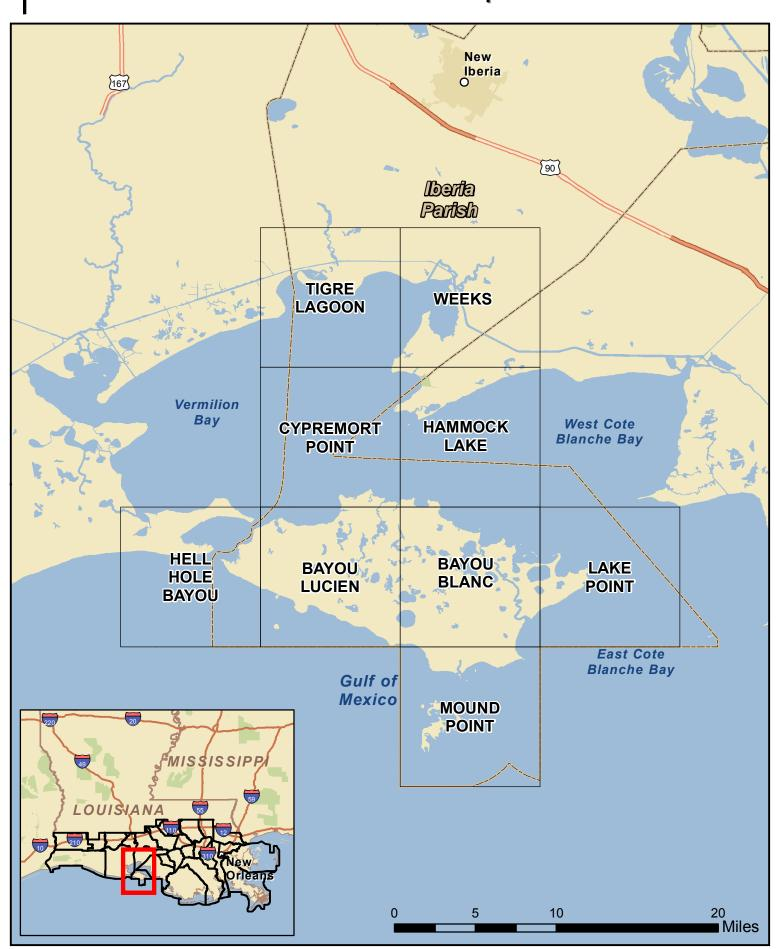
Southeast Louisiana Area Contingency Plan Sensitive Site Index

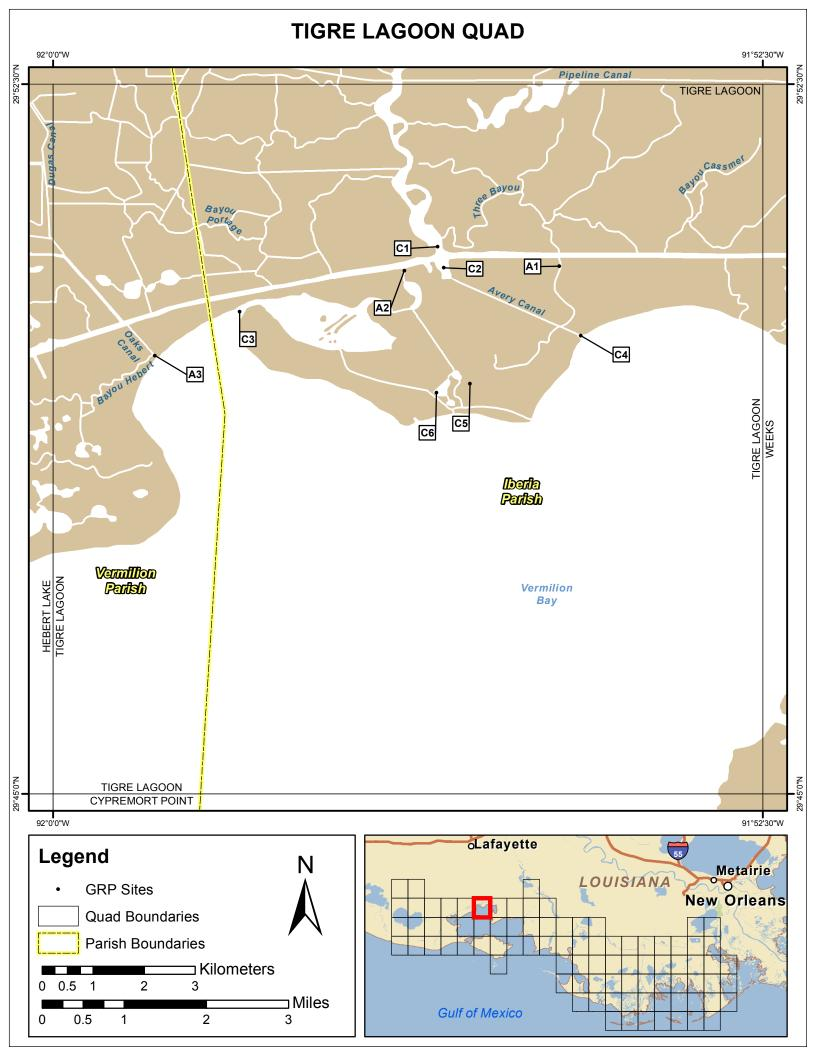
The following compilation of sensitive sites is a result of the hard work of Morgan City Area Stakeholders. The sites contained within this report will play a significant role in the development of the Geographic Response Plans, a geographic based response plan to oil and hazardous material releases.

Any modifications or additions to this set of data is welcomed and encouraged. Please contact the USCG MSU Morgan City Contingency Planning Specialist to make any submissions.

Southeast Louisiana ACP

Iberia Parish Index Map





Southeast Louisiana Area Contingency Flan		Sensitive Site index
Site Information: A1	Lo	cation Information
Name: Bayou at Intracoastal Waterway	Parish:	Iberia
	Quad Name:	Tigre Lagoon
Priority: A	Quad Number:	2909109
Site Alias: N/A	Mile Marker:	144.5
Cita Deparintian, Consitivo Habitat	Managed (Y/N)?:	N
Site Description: Sensitive Habitat	Latitude:	29° 50' 34.513" N
	Longitude:	91° 54' 38.915" W
Response Cor	siderations	
Site Strategy: Deflection Booming	Site Strategy Co	mments:
Site Waterbody Type: Narrow Tidal Channel		
Current Wave Action: Current >1 kt		
Waterbody Opening: < 500 ft		
Resources	At Risk	
ESI Code: 10A	Resources At R	isk Comments:
ESI Description 10A: Salt- and brackish-water marshes	Sensitive Habita	t
Contact Inf	ormation	
Contact: N/A	Special Contact	:
Site Statistics		
Submitted By DEQ-Shane Miller and Steve Lorio	State Submitter:	DEQ-Shane Miller and Steve Lorio
	State Occurrent	s. Canaitiva Habitat
Submit Date: 2013.04.16	State Comments	s: Sensitive Habitat

Southeast Louisiana Area Contingency Flan		Sensitive Site index
Site Information: A2	Lo	cation Information
Name: Mouth of Tigre Lagoon at Intracoastal Waterway	Parish:	Iberia
	Quad Name:	Tigre Lagoon
Priority: A	Quad Number:	2909109
Site Alias: N/A	Mile Marker:	146.1
Oth Day 1 of the Octavity of Hellings	Managed (Y/N)?:	N
Site Description: Sensitive Habitat	Latitude:	29° 50′ 31.849″ N
	Longitude:	91° 56' 17.218" W
Response C	onsiderations	
Site Strategy: Deflection Booming	Site Strategy Co	omments:
Site Waterbody Type: Narrow Tidal Channel		
Current Wave Action: Current >1 kt		
Waterbody Opening: < 500 ft		
Resourc	es At Risk	
ESI Code: 10D	Resources At R	lisk Comments:
ESI Description 10D: Scrub-shrub wetlands	Sensitive Habita	t
Contact Information		
Contact: N/A	Special Contact	:
Site Statistics		
Submitted By DEQ-Shane Miller and Steve Lorio	State Submitter:	: DEQ-Shane Miller and Steve Lorio
		0
Submit Date: 2013.04.16	State Comments	s: Sensitive Habitat

Southeast Louisiana Area Contingency Flan	Sensitive Site index
Site Information: A3	Location Information
Name: Oaks Canal / Herbert Bayou	Parish: Vermilion
	Quad Name: Tigre Lagoon
Priority: A	Quad Number: 2909109
Site Alias: N/A	Mile Marker:
Site Description: Sensitive Habitat	Managed (Y/N)?: N
Site Description. Sensitive Habitat	Latitude: 29° 49' 37.968" N
	Longitude: 91° 58′ 55.616″ W
Response Co	nsiderations
Site Strategy: Deflection Booming	Site Strategy Comments:
Site Waterbody Type: Narrow Tidal Channel	
Current Wave Action: Current >1 kt	
Waterbody Opening: < 500 ft	
Resource	s At Risk
ESI Code: 10A	Resources At Risk Comments:
ESI Description 10A: Salt- and brackish-water marshes	Inlet To Marsh From Bay
Contact In	formation
Contact: N/A	Special Contact:
Site Sta	ntistics
Submitted By LDWF-DJ Garland and Cassidy Lejeune	State Submitter: LDWF/Lafourche Parish/LDEQ
Submit Date: 2013.04.16	State Comments:

	cation Information	
Parish:	Iberia	
Quad Name:	Tigre Lagoon	
Quad Number:	2909109	
Mile Marker:		
Managed (Y/N)?:	N	
Latitude:	29° 50' 46.937" N	
Longitude:	91° 55' 56.180" W	
nsiderations		
Site Strategy Co	omments:	
s At Risk		
Resources At R	Risk Comments:	
Marshland and f	isheries	
Contact Information		
Special Contact	:	
Site Statistics		
State Submitter	: DEQ/St. Mary Parish/DNR/CPRA	
State Comments	s: Point is in question by State	
	Quad Name: Quad Number: Mile Marker: Managed (Y/N)?: Latitude: Longitude: Site Strategy Considerations State Submitters	

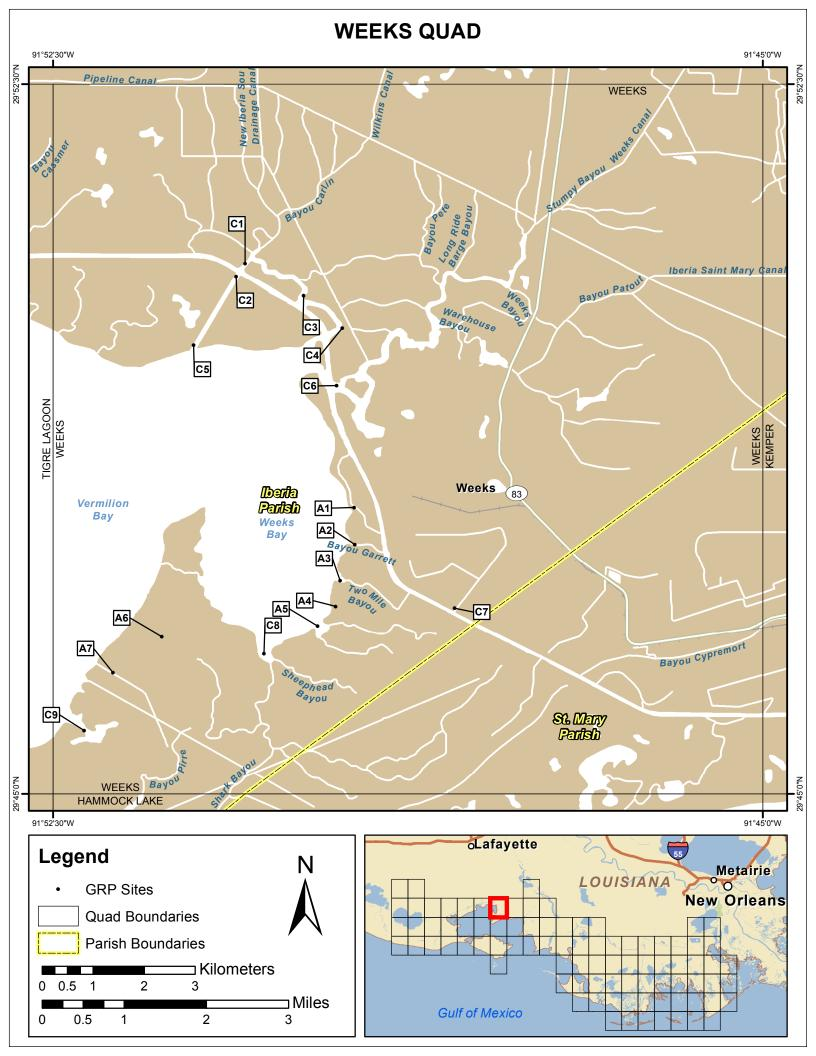
Site Information: C2	Location Information	
Name: Intersection of Avery Canal and Intracoastal	Parish: Iberia	
Waterway	Quad Name: Tigre Lagoon	
Priority: C	Quad Number: 2909109	
Site Alias: None	Mile Marker:	
Site Description: Marshland and fisheries	Managed (Y/N)?: N	
Site Description. Maismand and lishenes	Latitude: 29° 50′ 33.490″ N	
	Longitude: 91° 55′ 52.217″ W	
Response Co	nsiderations	
Site Strategy: Deflection Booming	Site Strategy Comments:	
Site Waterbody Type: Narrow Tidal Channel		
Current Wave Action: Current >1 kt		
Waterbody Opening: < 500 ft		
Resources	At Risk	
ESI Code: 10A	Resources At Risk Comments:	
ESI Description 10A: Salt- and brackish-water marshes	Marshland and fisheries	
Contact Information		
Contact: N/A	Special Contact:	
Site Statistics		
Submitted By Prescott Marshall	State Submitter: DEQ/Iberia Parish/LDWF/DNR/CPRA	
	State Commenter Agencies conque with point	
Submit Date: 2012.09.12	State Comments: Agencies concur with point	

- Countract Louisiana 7 troa Contingonoy 1 lan	
Site Information: C3	Location Information
Name: Eastern Entrance/ Tigre Lagoon	Parish: Iberia
	Quad Name: Tigre Lagoon
Priority: C	Quad Number: 2909109
Site Alias: None	Mile Marker:
Site Description: Entrance from Vermillion bay	Managed (Y/N)?: N
One Description. Enterior from Volument Say	Latitude: 29° 50′ 06.045″ N
	Longitude: 91° 58′ 01.697″ W
Response Co	nsiderations
Site Strategy: Deflection Booming	Site Strategy Comments:
Site Waterbody Type: Narrow Tidal Channel	
Current Wave Action: Current >1 kt	
Waterbody Opening: < 500 ft	
Resources	s At Risk
ESI Code: 10A	Resources At Risk Comments:
ESI Description 10A: Salt- and brackish-water marshes	Marshland and fisheries
Contact Inf	formation
Contact: N/A	Special Contact:
Site Sta	tistics
Submitted By Prescott Marshall	State Submitter: DEQ/Iberia Parish/LDWF/DNR/CPRA
Submit Date: 2012.09.12	State Comments: Agencies concur with point

Southeast Estilolaria 7 troa Sontingeney 1 fair	Conontro Che maex
Site Information: C4	Location Information
Name: Western Entrance/Tigre Lagoon	Parish: Iberia
	Quad Name: Tigre Lagoon
Priority: C	Quad Number: 2909109
Site Alias: None	Mile Marker:
Site Description: Entrance from Vermillion bay	Managed (Y/N)?: N
Site Description. Entrance from Vermillion bay	Latitude: 29° 49' 50.619" N
	Longitude: 91° 54′ 25.385″ W
Response Co	nsiderations
Site Strategy: Diversion Booming to Collection Point	Site Strategy Comments:
Site Waterbody Type: Narrow Tidal Channel	
Current Wave Action: Current >1 kt	
Waterbody Opening: < 500 ft	
Resource	s At Risk
ESI Code: 10A	Resources At Risk Comments:
ESI Description 10A: Salt- and brackish-water marshes	Marshland and fisheries
Contact In	formation
Contact: N/A	Special Contact:
Site Sta	atistics
Submitted By Prescott Marshall	State Submitter: DEQ/Iberia Parish/LDWF/DNR/CPRA
Submit Date: 2012.09.12	State Comments: Agencies concur with point

Site Information: C5	Location Information	
Name: Southwestern Entrance/Tigre Lagoon	Parish: Iberia	
	Quad Name: Tigre Lagoon	
Priority: C	Quad Number: 2909109	
Site Alias: None	Mile Marker:	
Site Description: Entrance from Vermillion bay	Managed (Y/N)?: N	
Che Description: I make to the transfer say	Latitude: 29° 49' 20.133" N	
	Longitude: 91° 55′ 35.672″ W	
Response Co	nsiderations	
Site Strategy: Exclusion Booming	Site Strategy Comments:	
Site Waterbody Type: Narrow Tidal Channel		
Current Wave Action: Currents <1 kt		
Waterbody Opening: < 500 ft		
Resource	s At Risk	
ESI Code: 10A	Resources At Risk Comments:	
ESI Description 10A: Salt- and brackish-water marshes	Marshland and fisheries	
Contact Information		
Contact: N/A	Special Contact:	
Site Sta	tistics	
Submitted By Prescott Marshall	State Submitter: DEQ/lberia Parish/LDWF/DNR/CPRA	
Submit Date: 2012.09.12	State Comments: Agencies concur with point	

- Countries Edulation 7 from Continuation of Flam		
Site Information: C6	Location Information	
Name: Southeastern Entrance/Tigre Lagoon	Parish: Iberia	
	Quad Name: Tigre Lagoon	
Priority: C	Quad Number: 2909109	
Site Alias: None	Mile Marker:	
Site Description: Entrance from Vermillion bay	Managed (Y/N)?: N	
One Description. Entrance from Volument Bay	Latitude: 29° 49' 14.331" N	
	Longitude: 91° 55′ 56.997″ W	
Response Co	nsiderations	
Site Strategy: Deflection Booming	Site Strategy Comments:	
Site Waterbody Type: Narrow Tidal Channel		
Current Wave Action: Current >1 kt		
Waterbody Opening: < 500 ft		
Resource	s At Risk	
ESI Code: 10A	Resources At Risk Comments:	
ESI Description 10A: Salt- and brackish-water marshes	Marshland and fisheries	
Contact Information		
Contact: N/A	Special Contact:	
Site Sta	tistics	
Submitted By Prescott Marshall	State Submitter: DEQ/lberia Parish/LDWF/DNR/CPRA	
Submit Date: 2012.09.12	State Comments: Agencies concur with point	
	1	



Location Information Parish: Iberia
Parish: Iberia
Quad Name: Weeks
Quad Number: 2909110
Mile Marker:
Managed (Y/N)?: N
Latitude: 29° 48′ 01.622″ N
Longitude: 91° 49' 19.018" W
nsiderations
Site Strategy Comments:
s At Risk
Resources At Risk Comments:
Sensitive Habitat
formation
Special Contact:
tistics
State Submitter: DEQ-Shane Miller and Steve Lorio
State Comments: Sensitive Habitat

Southeast Louisiana Area Contingency Flam	Sensitive Site index	
Site Information: A2	Location Information	
Name: Bayou Garrett at Weeks Bay	Parish: Iberia	
	Quad Name: Weeks	
Priority: A	Quad Number: 2909110	
Site Alias: N/A	Mile Marker:	
Site Description: Sensitive Habitat	Managed (Y/N)?: N	
Site Description: Sensitive Habitat	Latitude: 29° 47′ 37.960″ N	
	Longitude: 91° 49′ 18.767″ W	
Response Cor	siderations	
Site Strategy: Deflection Booming	Site Strategy Comments:	
Site Waterbody Type: Narrow Tidal Channel		
Current Wave Action: Current >1 kt		
Waterbody Opening: < 500 ft		
Resources	At Risk	
ESI Code: 10A	Resources At Risk Comments:	
ESI Description 10A: Salt- and brackish-water marshes	Sensitive Habitat	
Contact Information		
Contact: N/A	Special Contact:	
Site Statistics		
Submitted By DEQ-Shane Miller and Steve Lorio	State Submitter: DEQ-Shane Miller and Steve Lorio	
	State Comments: Sensitive Habitat	
Submit Date: 2013.04.16	State Comments: Sensitive Habitat	

Southouse Eduloidha 7 (16d Sontingons) 1 lan		
Site Information: A3	Location Information	
Name: Two Mouth Bayou at Weeks Bay	Parish: Iberia	
	Quad Name: Weeks	
Priority: A	Quad Number: 2909110	
Site Alias: N/A	Mile Marker:	
Site Description: Sensitive Habitat	Managed (Y/N)?: N	
Site Description. Sensitive Habitat	Latitude: 29° 47′ 15.026″ N	
	Longitude: 91° 49' 28.062" W	
Response Co	nsiderations	
Site Strategy: Exclusion Booming	Site Strategy Comments:	
Site Waterbody Type: Narrow Tidal Channel		
Current Wave Action: Currents <1 kt		
Waterbody Opening: < 500 ft		
Resources	s At Risk	
ESI Code: 10A	Resources At Risk Comments:	
ESI Description 10A: Salt- and brackish-water marshes	Sensitive Habitat	
Contact Information		
Contact: N/A	Special Contact:	
Site Sta	tistics	
Submitted By DEQ-Shane Miller and Steve Lorio	State Submitter: DEQ-Shane Miller and Steve Lorio	
	State Comments: Sensitive Habitat	
Submit Date: 2013.04.16	State Comments. Sensitive Habitat	

Countract Louisiana 7 (10a Contingonoy 1 lan	
Site Information: A4	Location Information
Name: Multiple Bayous (north) at Weeks Bay	Parish: Iberia
	Quad Name: Weeks
Priority: A	Quad Number: 2909110
Site Alias: N/A	Mile Marker:
Site Description: Sensitive Habitat	Managed (Y/N)?: N
Site Description. Sensitive Habitat	Latitude: 29° 46′ 58.806″ N
	Longitude: 91° 49' 30.926" W
Response Co	nsiderations
Site Strategy: Exclusion Booming	Site Strategy Comments:
Site Waterbody Type: Narrow Tidal Channel	
Current Wave Action: Currents <1 kt	
Waterbody Opening: < 500 ft	
Resources	s At Risk
ESI Code: 10A	Resources At Risk Comments:
ESI Description 10A: Salt- and brackish-water marshes	Sensitive Habitat
Contact Inf	ormation
Contact: N/A	Special Contact:
Site Sta	tistics
Submitted By DEQ-Shane Miller and Steve Lorio	State Submitter: DEQ-Shane Miller and Steve Lorio
	State Comments: Sensitive Habitat
Submit Date: 2013.04.16	State Comments: Sensitive Habitat

Southoust Estimated 7 troa Contingonsy 1 lan	
Site Information: A5	Location Information
Name: Multiple Bayous (south) at Weeks Bay	Parish: Iberia
	Quad Name: Weeks
Priority: A	Quad Number: 2909110
Site Alias: N/A	Mile Marker:
Site Description: Sensitive Habitat	Managed (Y/N)?: N
one bescription. Densitive Habitat	Latitude: 29° 46′ 46.313″ N
	Longitude: 91° 49' 42.230" W
Response Co	nsiderations
Site Strategy: Exclusion Booming	Site Strategy Comments:
Site Waterbody Type: Narrow Tidal Channel	
Current Wave Action: Currents <1 kt	
Waterbody Opening: 500-1000 ft	
Resource	s At Risk
ESI Code: 10A	Resources At Risk Comments:
ESI Description 10A: Salt- and brackish-water marshes	Sensitive Habitat
Contact In	formation
Contact: N/A	Special Contact:
Site Sta	tistics
Submitted By DEQ-Shane Miller and Steve Lorio	State Submitter: DEQ-Shane Miller and Steve Lorio
	State Comments: Sensitive Habitat
Submit Date: 2013.04.16	State Comments: Sensitive Habitat

Southeast Louisiana Area Contingency Flair	
Site Information: A6	Location Information
Name: Canal (north)	Parish: Iberia
	Quad Name: Weeks
Priority: A	Quad Number: 2909110
Site Alias: N/A	Mile Marker:
Site Department Considive Habitet	Managed (Y/N)?: N
Site Description: Sensitive Habitat	Latitude: 29° 46′ 39.606″ N
	Longitude: 91° 51′ 21.062″ W
Response Cor	nsiderations
Site Strategy: Exclusion Booming	Site Strategy Comments:
Site Waterbody Type: Narrow Tidal Channel	
Current Wave Action: Currents <1 kt	
Waterbody Opening: < 500 ft	
Resources	At Risk
ESI Code: 10A	Resources At Risk Comments:
ESI Description 10A: Salt- and brackish-water marshes	Sensitive Habitat
Contact Inf	ormation
Contact: N/A	Special Contact:
Site Statistics	
Submitted By DEQ-Shane Miller and Steve Lorio	State Submitter: DEQ-Shane Miller and Steve Lorio
	State Comments: Sensitive Habitat
Submit Date: 2013.04.16	State Comments: Sensitive Habitat

Southeast Louisiana Area Contingency Flair	
Site Information: A7	Location Information
Name: Canal (south)	Parish: Iberia
	Quad Name: Weeks
Priority: A	Quad Number: 2909110
Site Alias: N/A	Mile Marker:
Cita Deparintian, Consitive Habitet	Managed (Y/N)?: N
Site Description: Sensitive Habitat	Latitude: 29° 46′ 16.820″ N
	Longitude: 91° 51′ 52.072″ W
Response Cor	nsiderations
Site Strategy: Exclusion Booming	Site Strategy Comments:
Site Waterbody Type: Narrow Tidal Channel	
Current Wave Action: Currents <1 kt	
Waterbody Opening: < 500 ft	
Resources	At Risk
ESI Code: 10A	Resources At Risk Comments:
ESI Description 10A: Salt- and brackish-water marshes	Sensitive Habitat
Contact Inf	ormation
Contact: N/A	Special Contact:
Site State	tistics
Submitted By DEQ-Shane Miller and Steve Lorio	State Submitter: DEQ-Shane Miller and Steve Lorio
	State Comments: Sensitive Habitat
Submit Date: 2013.04.16	State Comments: Sensitive Habitat

Southeast Louisiana Area Contingency Flan	Sensitive Site index
Site Information: C1	Location Information
Name: Bayou Carlin at Intracoastal Waterway	Parish: Iberia
	Quad Name: Weeks
Priority: C	Quad Number: 2909110
Site Alias: None	Mile Marker:
Site Description: North side of ICW	Managed (Y/N)?: N
Site Description: North side of ICW	Latitude: 29° 50′ 36.294″ N
	Longitude: 91° 50′ 28.215″ W
Response Cor	siderations
Site Strategy: Deflection Booming	Site Strategy Comments:
Site Waterbody Type: Narrow Tidal Channel	
Current Wave Action: Current >1 kt	
Waterbody Opening: 500-1000 ft	
Resources	At Risk
ESI Code: 10A	Resources At Risk Comments:
ESI Description 10A: Salt- and brackish-water marshes	Marshland and fisheries
Contact Info	ormation
Contact: N/A	Special Contact:
Site Stat	istics
Submitted By Prescott Marshall	State Submitter: DEQ/Iberia Parish/LDWF/DNR/CPRA
	State Comments: Agencies concur with point
Submit Date: 2012.09.12	State Comments. Agencies concur with point

Southbast Estisiana 7 trea Sontingeney 1 lan	
Site Information: C2	Location Information
Name: Weeks Island Channel at Intracoastal Waterway	Parish: Iberia
	Quad Name: Weeks
Priority: C	Quad Number: 2909110
Site Alias: None	Mile Marker:
Site Description: Marshland and fisheries	Managed (Y/N)?: N
Site Description. Maismand and lisheres	Latitude: 29° 50′ 28.123″ N
	Longitude: 91° 50′ 33.906″ W
Response Con	siderations
Site Strategy: Deflection Booming	Site Strategy Comments:
Site Waterbody Type: Narrow Tidal Channel	
Current Wave Action: Current >1 kt	
Waterbody Opening: < 500 ft	
Resources	At Risk
ESI Code: 10A	Resources At Risk Comments:
ESI Description 10A: Salt- and brackish-water marshes	Marshland and fisheries
Contact Info	ormation
Contact: N/A	Special Contact:
Site Stat	istics
Submitted By Prescott Marshall	State Submitter: DEQ/Iberia Parish/LDWF/DNR/CPRA
	State Comments: Agencies concur with point
Submit Date: 2012.09.12	State Comments. Agencies concur with point

Southeast Louisiana Area Contingency Flan	Sensitive Site index
Site Information: C3	Location Information
Name: Bayou at Intracoastal Waterway (north)	Parish: Iberia
	Quad Name: Weeks
Priority: C	Quad Number: 2909110
Site Alias: None	Mile Marker:
Site Description: Within the vicinity of Weeks Island	Managed (Y/N)?: N
Site Description. Within the vicinity of Weeks Island	Latitude: 29° 50′ 16.121″ N
	Longitude: 91° 49′ 51.200″ W
Response Con	siderations
Site Strategy: Deflection Booming	Site Strategy Comments:
Site Waterbody Type: Narrow Tidal Channel	
Current Wave Action: Current >1 kt	
Waterbody Opening: < 500 ft	
Resources	At Risk
ESI Code: 10A	Resources At Risk Comments:
ESI Description 10A: Salt- and brackish-water marshes	Marshland and fisheries
Contact Info	ormation
Contact: N/A	Special Contact:
Site Stat	istics
Submitted By Prescott Marshall	State Submitter: DEQ/Iberia Parish/LDWF/DNR/CPRA
	State Comments: Agencies concur with point
Submit Date: 2012.09.12	Class Commontos Agonolog Conodi With Politic

Southeast Louisiana Area Contingency Flair	Sensitive Site muck
Site Information: C4	Location Information
Name: Bayou at Intracoastal Waterway (central)	Parish: Iberia
	Quad Name: Weeks
Priority: C	Quad Number: 2909110
Site Alias: None	Mile Marker:
Site Description: Within the vicinity of Weeks Island	Managed (Y/N)?: N
Site Description. Within the vicinity of Weeks Island	Latitude: 29° 49' 55.370" N
	Longitude: 91° 49' 26.618" W
Response Co	nsiderations
Site Strategy: Deflection Booming	Site Strategy Comments:
Site Waterbody Type: Narrow Tidal Channel	
Current Wave Action: Current >1 kt	
Waterbody Opening: < 500 ft	
Resource	s At Risk
ESI Code: 10A	Resources At Risk Comments:
ESI Description 10A: Salt- and brackish-water marshes	Marshland and fisheries
Contact In	formation
Contact: N/A	Special Contact:
Site Sta	atistics
Submitted By Prescott Marshall	State Submitter: DEQ/Iberia Parish/LDWF/DNR/CPRA
Submit Date: 2012.09.12	State Comments: Agencies concur with point
20.2.002	

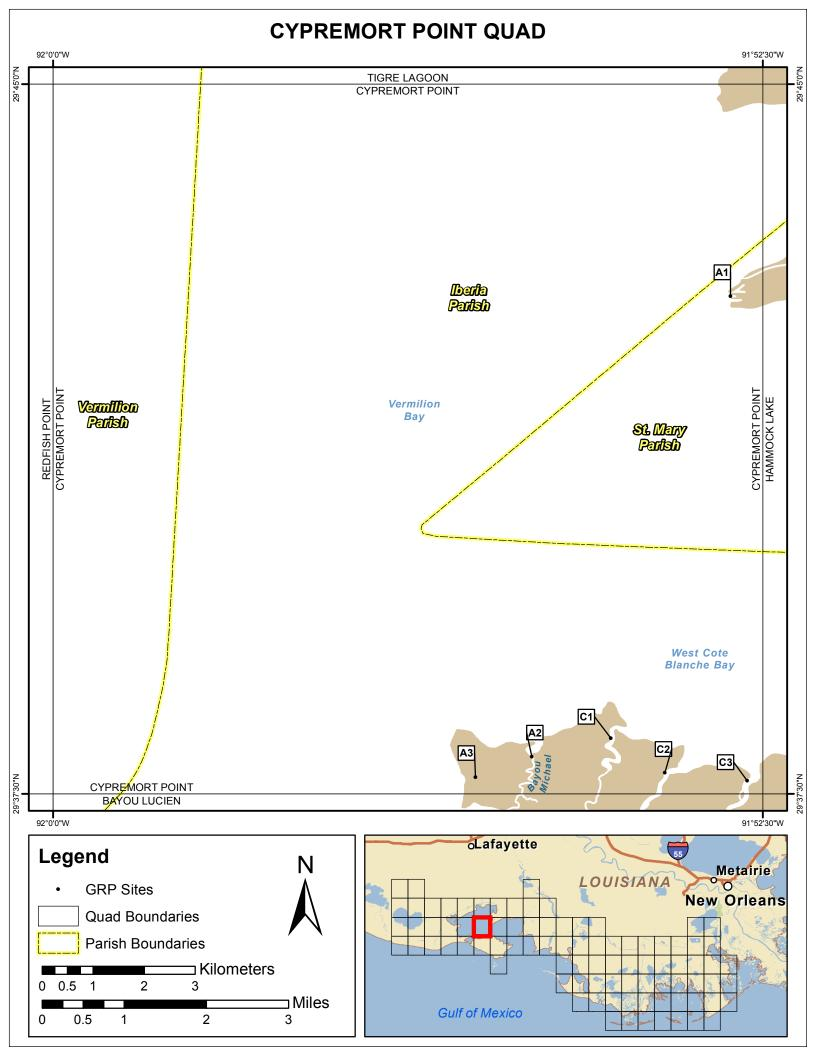
Southeast Louisiana Area Contingency Flan	Sensitive Site muck
Site Information: C5	Location Information
Name: Weeks Bay Channel	Parish: Iberia
	Quad Name: Weeks
Priority: C	Quad Number: 2909110
Site Alias: None	Mile Marker:
Site Description: Tidal inlet from the North side of Weeks	Managed (Y/N)?: N
Bay	Latitude: 29° 49' 44.438" N
	Longitude: 91° 51′ 01.003″ W
Response Con	siderations
Site Strategy: Deflection Booming	Site Strategy Comments:
Site Waterbody Type: Narrow Tidal Channel	
Current Wave Action: Current >1 kt	
Waterbody Opening: < 500 ft	
Resources	At Risk
ESI Code: 10A	Resources At Risk Comments:
ESI Description 10A: Salt- and brackish-water marshes	Marshland and fisheries
Contact Info	ormation
Contact: N/A	Special Contact:
Site Stat	istics
Submitted By Prescott Marshall	State Submitter: DEQ/lberia Parish/LDWF/DNR/CPRA
	State Comments: Agencies concur with point
Submit Date: 2012.09.12	Cities Commenter : general contain with point

Site Information: C6	Location Information
Name: Bayou at Intracoastal Waterway (south)	Parish: Iberia
	Quad Name: Weeks
Priority: C	Quad Number: 2909110
Site Alias: None	Mile Marker:
Site Description: Southeast of Weeks Island	Managed (Y/N)?: N
One Besonption. Countrate of Wooke Island	Latitude: 29° 49′ 18.806″ N
	Longitude: 91° 49′ 30.210″ W
Response Co	nsiderations
Site Strategy: Deflection Booming	Site Strategy Comments:
Site Waterbody Type: Narrow Tidal Channel	
Current Wave Action: Current >1 kt	
Waterbody Opening: 500-1000 ft	
Resources	s At Risk
ESI Code: 10A	Resources At Risk Comments:
ESI Description 10A: Salt- and brackish-water marshes	Marshland and fisheries
Contact Inf	formation
Contact: N/A	Special Contact:
Site Sta	tistics
Submitted By Prescott Marshall	State Submitter: DEQ/Iberia Parish/LDWF/DNR/CPRA
Submit Date: 2012.09.12	State Comments: Agencies concur with point

- Countract Econolaria 7 (10a Contingency 1 laif	
Site Information: C7	Location Information
Name: Entrance to old oil drilling channel from Intracoastal	Parish: Iberia
Waterway	Quad Name: Weeks
Priority: C	Quad Number: 2909110
Site Alias: None	Mile Marker:
Site Description: Marshland and fisheries	Managed (Y/N)?: N
One Description: Warehard and heriones	Latitude: 29° 46′ 57.669″ N
	Longitude: 91° 48′ 15.344″ W
Response Cor	nsiderations
Site Strategy: Deflection Booming	Site Strategy Comments:
Site Waterbody Type: Narrow Tidal Channel	
Current Wave Action: Current >1 kt	
Waterbody Opening: < 500 ft	
Resources	At Risk
ESI Code: 10A	Resources At Risk Comments:
ESI Description 10A: Salt- and brackish-water marshes	Marshland and fisheries
Contact Info	ormation
Contact: N/A	Special Contact:
Site Stat	tistics
Submitted By Prescott Marshall	State Submitter: DEQ/Iberia Parish/LDWF/DNR/CPRA
Submit Date: 2012 00 40	State Comments: Agencies concur with point
Submit Date: 2012.09.12	

Southeast Louisiana Area Contingency Flan	Sensitive Site index
Site Information: C8	Location Information
Name: Northern Entrance of Shark Bayou	Parish: Iberia
	Quad Name: Weeks
Priority: C	Quad Number: 2909110
Site Alias: None	Mile Marker:
Site Description: From Weeks Bay	Managed (Y/N)?: N
Site Description. From Weeks Bay	Latitude: 29° 46′ 29.108″ N
	Longitude: 91° 50′ 16.253″ W
Response Cor	siderations
Site Strategy: Deflection Booming	Site Strategy Comments:
Site Waterbody Type: Narrow Tidal Channel	
Current Wave Action: Current >1 kt	
Waterbody Opening: 500-1000 ft	
Resources	At Risk
ESI Code: 10A	Resources At Risk Comments:
ESI Description 10A: Salt- and brackish-water marshes	Marshland and fisheries
Contact Info	ormation
Contact: N/A	Special Contact:
Site Stat	istics
Submitted By Prescott Marshall	State Submitter: DEQ/Iberia Parish/LDWF/DNR/CPRA
	State Comments: Agencies concur with point
Submit Date: 2012.09.12	State Comments. Agencies concur with point

Oli I f	Constitute Cite Index	
Site Information: C9	Location Information	
Name: Western Side of Shark Island	Parish: Iberia	
	Quad Name: Weeks	
Priority: C	Quad Number: 2909110	
Site Alias: None	Mile Marker:	
Site Description: From Vermillion Bay	Managed (Y/N)?: N	
Site Description. From Vermillion Day	Latitude: 29° 45′ 40.085″ N	
	Longitude: 91° 52′ 10.366″ W	
Response Considerations		
Site Strategy: Exclusion Booming	Site Strategy Comments:	
Site Waterbody Type: Narrow Tidal Channel		
Current Wave Action: Currents <1 kt		
Waterbody Opening: < 500 ft		
Resource	s At Risk	
ESI Code: 10A	Resources At Risk Comments:	
ESI Description 10A: Salt- and brackish-water marshes	Marshland and fisheries	
Contact Information		
Contact: N/A	Special Contact:	
Site Statistics		
Submitted By Prescott Marshall	State Submitter: DEQ/Iberia Parish/LDWF/DNR/CPRA	
Submit Date: 2012.09.12	State Comments: Agencies concur with point	



ation		
Contact Information		
Site Statistics		
ish/DNR/CPRA		

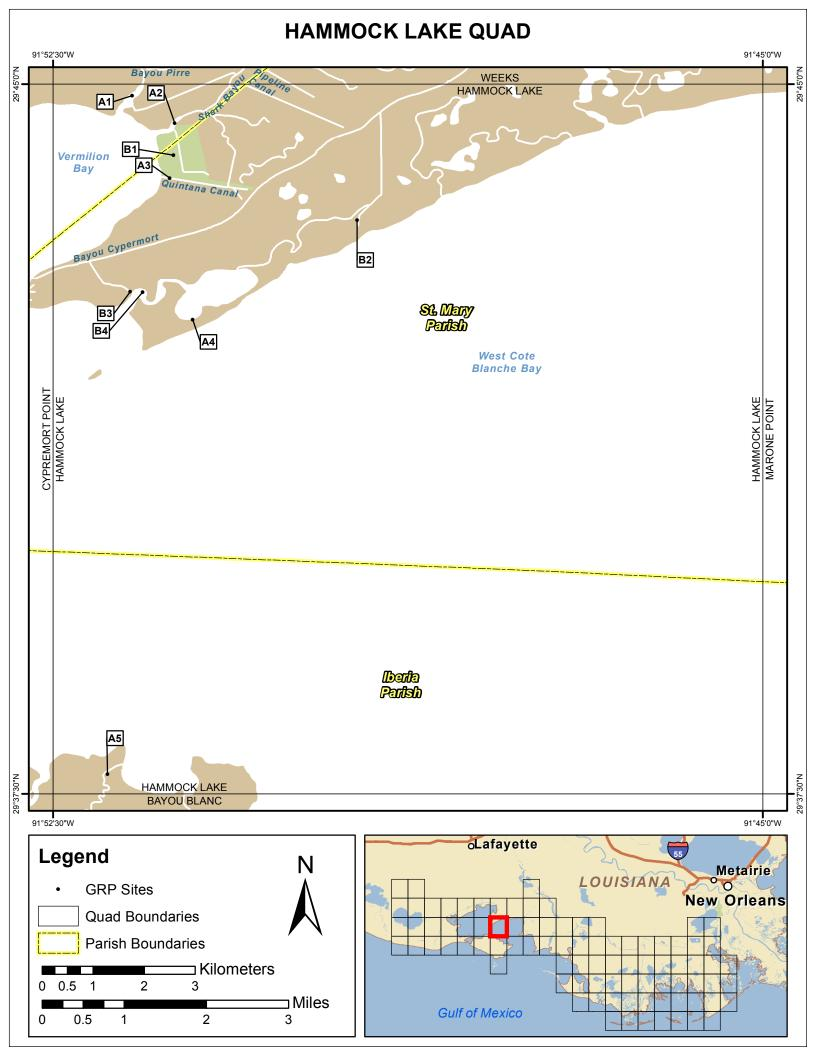
Site Information:	Location Information	
Site Information: A2	Location Information	
Name: Bayou Michel	Parish: Iberia	
	Quad Name: Cypremort Point	
Priority: A	Quad Number: 2909117	
Site Alias: N/A	Mile Marker:	
Site Description: State Refuge part of Marsh Island Refuge	Managed (Y/N)?: Y - Wildlife Refuge	
Old Description. Old to Rollago part of Maron Iolana Rollago	Latitude: 29° 37′ 53.688″ N	
	Longitude: 91° 54′ 56.372″ W	
Response Cor	nsiderations	
Site Strategy: Deflection Booming	Site Strategy Comments:	
Site Waterbody Type: Narrow Tidal Channel		
Current Wave Action: Current >1 kt		
Waterbody Opening: < 500 ft		
Resources	At Risk	
ESI Code: 10A	Resources At Risk Comments:	
ESI Description 10A: Salt- and brackish-water marshes	Sensitive habitat	
Contact Information		
Contact: LDWF	Special Contact:	
Site Statistics		
Submitted By LDWF-DJ Garland and Cassidy Lejeune	State Submitter: LDWF/Lafourche Parish/LDEQ	
Submit Date: 2013.04.16	State Comments:	

Southeast Louisiana Area Contingency Flan	Sensitive Site maex	
Site Information: A3	Location Information	
Name: Multiple Bayous	Parish: Iberia	
	Quad Name: Cypremort Point	
Priority: A	Quad Number: 2909117	
Site Alias: N/A	Mile Marker:	
Site Description: State Refuge part of Marsh Island Refuge	Managed (Y/N)?: Y - Wildlife Refuge	
Olde Description. Olde Neruge part of Marsh Island Neruge	Latitude: 29° 37′ 40.759″ N	
	Longitude: 91° 55′ 32.247″ W	
Response Cor	nsiderations	
Site Strategy: Exclusion Booming	Site Strategy Comments:	
Site Waterbody Type: Narrow Tidal Channel		
Current Wave Action: Currents <1 kt		
Waterbody Opening: 500-1000 ft		
Resources	At Risk	
ESI Code: 10A	Resources At Risk Comments:	
ESI Description 10A: Salt- and brackish-water marshes	Sensitive habitat	
Contact Information		
Contact: LDWF	Special Contact:	
Site Statistics		
Submitted By DEQ-Shane Miller and Steve Lorio	State Submitter: DEQ-Shane Miller and Steve Lorio	
Submit Date: 2013.04.16	State Comments: Sensitive Habitat	

Site Information: C1	Location Information	
Name: Entrance to Lucien Bayou from Vermilion Bay	Parish: Iberia	
	Quad Name: Cypremort Point	
Priority: C	Quad Number: 2909117	
Site Alias: None	Mile Marker:	
Site Description: State Refuge part of Marsh Island Refuge	Managed (Y/N)?: Y - Wildlife Refuge	
One Description. Otale Nortage part of Maron Island Nortage	Latitude: 29° 38′ 05.334″ N	
	Longitude: 91° 54′ 06.247″ W	
Response Co	nsiderations	
Site Strategy: Deflection Booming	Site Strategy Comments:	
Site Waterbody Type: Narrow Tidal Channel		
Current Wave Action: Current >1 kt		
Waterbody Opening: < 500 ft		
Resources	s At Risk	
ESI Code: 10A	Resources At Risk Comments:	
ESI Description 10A: Salt- and brackish-water marshes	Sensitive habitat	
Contact Information		
Contact: LDWF	Special Contact:	
Site Statistics		
Submitted By Prescott Marshall	State Submitter: DEQ/lberia Parish/LDWF/DNR/CPRA	
Submit Date: 2012.09.12	State Comments: Agencies concur with point	

Location Information		
Parish: Iberia		
Quad Name: Cypremort Point		
Quad Number: 2909117		
Mile Marker:		
Managed (Y/N)?: Y - Wildlife Refuge		
Latitude: 29° 37' 43.236" N		
Longitude: 91° 53′ 32.074″ W		
Response Considerations		
Site Strategy Comments:		
s At Risk		
Resources At Risk Comments:		
Sensitive habitat		
Contact Information		
Special Contact:		
Site Statistics		
State Submitter: DEQ/lberia Parish/LDWF/DNR/CPRA		
State Comments: Agencies concur with point		

Location Information		
Parish: Iberia		
Quad Name: Cypremort Point		
Quad Number: 2909117		
Mile Marker:		
Managed (Y/N)?: Y - Wildlife Refuge		
Latitude: 29° 37′ 38.264″ N		
Longitude: 91° 52′ 39.850″ W		
nsiderations		
Site Strategy Comments:		
s At Risk		
Resources At Risk Comments:		
Sensitive habitat		
Contact Information		
Special Contact:		
Site Statistics		
State Submitter: DEQ/lberia Parish/LDWF/DNR/CPRA		
State Comments: Agencies concur with point		



Southeast Louisiana Area Contingency Flair		Sensitive Site index
Site Information: A1	Lo	ocation Information
Name: Northwest Cypremort Point Inlet	Parish:	Iberia
	Quad Name:	Hammock Lake
Priority: A	Quad Number:	2909118
Site Alias: N/A	Mile Marker:	
Site Description: Inlet	Managed (Y/N)?:	: N
Site Description. Inlet	Latitude:	29° 44' 52.785" N
	Longitude:	91° 51' 40.031" W
Response Con	nsiderations	
Site Strategy: Deflection Booming	Site Strategy Co	omments:
Site Waterbody Type: Narrow Tidal Channel	-	
Current Wave Action: Current >1 kt	-	
Waterbody Opening: < 500 ft		
Resources	S At Risk	
ESI Code: 10D	Resources At F	Risk Comments:
ESI Description 10D: Scrub-shrub wetlands		
Contact Information		
Contact: N/A	Special Contact	:
Site Statistics		
Submitted By DNR/CPRA	State Submitter	: DNR/CPRA
	State Comments	s·
Submit Date: 2013.04.16		···

Southeast Louisiana Area Contingency Flan	Sensitive Site index
Site Information: A2	Location Information
Name: Shark Bayou	Parish: Iberia
	Quad Name: Hammock Lake
Priority: A	Quad Number: 2909118
Site Alias: N/A	Mile Marker:
Site Description: Inlet	Managed (Y/N)?: N
one bescription. Illiet	Latitude: 29° 44′ 35.583″ N
	Longitude: 91° 51′ 12.848″ W
Response Co	nsiderations
Site Strategy: Diversion Booming to Collection Point	Site Strategy Comments:
Site Waterbody Type: Narrow Tidal Channel	
Current Wave Action: Current >1 kt	
Waterbody Opening: 500-1000 ft	
Resources	s At Risk
ESI Code: 10A	Resources At Risk Comments:
ESI Description 10A: Salt- and brackish-water marshes	
Contact Information	
Contact: N/A	Special Contact:
Site Statistics	
Submitted By DNR/CPRA	State Submitter: DNR/CPRA
Submit Date: 2013.04.16	State Comments:

Southeast Louisiana Area Contingency Flan	Sensitive Site index	
Site Information: A3	Location Information	
Name: Quintana Canal	Parish: St. Mary	
	Quad Name: Hammock Lake	
Priority: A	Quad Number: 2909118	
Site Alias: None	Mile Marker:	
Site Description: Cypremort Pt. State Park	Managed (Y/N)?: Y - Wildlife Area	
Site Description. Cypremon Ft. State Fair	Latitude: 29° 44′ 00.545″ N	
	Longitude: 91° 51′ 16.243″ W	
Response Cor	siderations	
Site Strategy: Exclusion Booming	Site Strategy Comments:	
Site Waterbody Type: Narrow Tidal Channel		
Current Wave Action: Currents <1 kt		
Waterbody Opening: < 500 ft		
Resources	At Risk	
ESI Code: 10A	Resources At Risk Comments:	
ESI Description 10A: Salt- and brackish-water marshes	State Park	
Contact Information		
Contact: N/A	Special Contact:	
Site Stat	istics	
Submitted By EOC	State Submitter: DEQ/ St Mary Parish/DNR/CPRA	
	State Comments: State Concurs with Parish	
Submit Date: 2012.10.01	State Comments. State Concurs with Falish	

Southeast Louisiana Area Contingency Flan	Sensitive Site index	
Site Information: A4	Location Information	
Name: Mouth of Hammock Lake (south)	Parish: St. Mary	
	Quad Name: Hammock Lake	
Priority: A	Quad Number: 2909118	
Site Alias: Franklin Canal at ICW (Submitted by State)	Mile Marker:	
Site Description: Sensitive Habitat	Managed (Y/N)?: N	
Site Description. Sensitive Habitat	Latitude: 29° 42′ 30.928″ N	
	Longitude: 91° 51′ 01.618″ W	
Response Co	nsiderations	
Site Strategy: Deferred Action	Site Strategy Comments:	
Site Waterbody Type: Entrance to Bays, etc		
Current Wave Action: Breaking Waves >1.5 ft		
Waterbody Opening: 500-1000 ft		
Resources	s At Risk	
ESI Code: 10A	Resources At Risk Comments:	
ESI Description 10A: Salt- and brackish-water marshes	Sensitive Habitat	
Contact Information		
Contact: N/A	Special Contact:	
Site Sta	tistics	
Submitted By EOC	State Submitter: DEQ/ St Mary Parish/DNR/CPRA	
Submit Date: 2012.10.01	State Comments: State Concurs with Parish	
- Cubinit Buto. 2012.10.01		

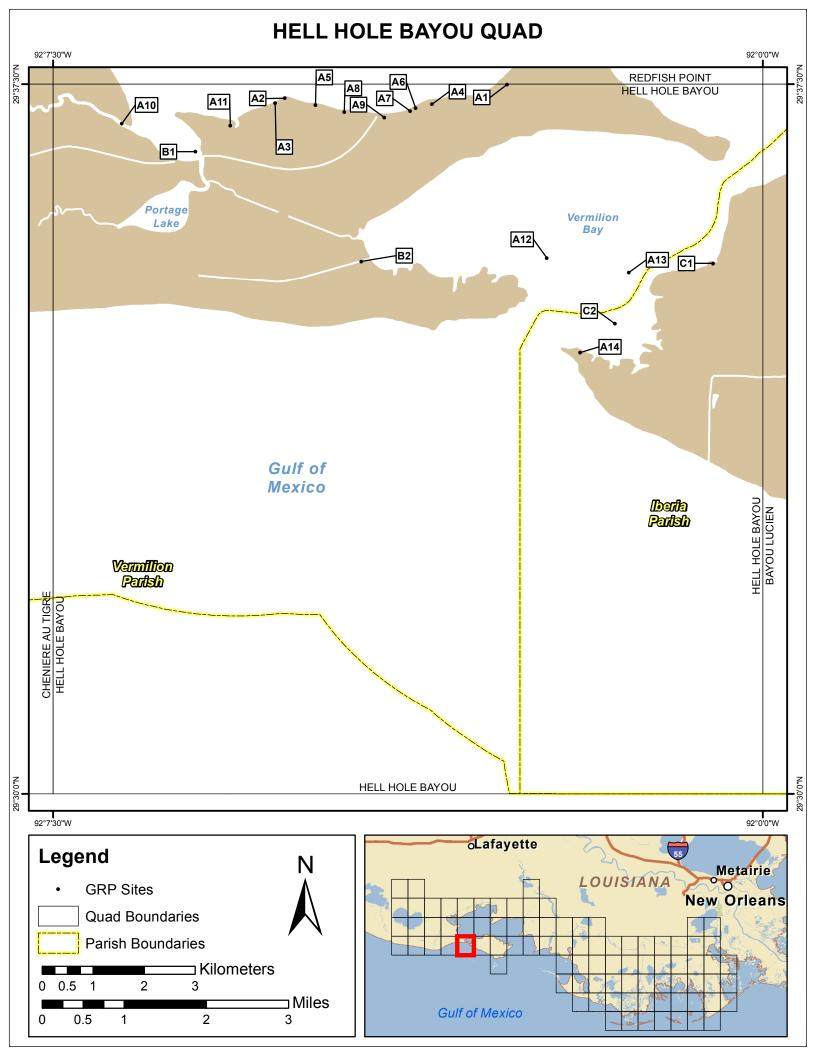
Southeast Louisiana Area Contingency Flan	Sensitive Site index	
Site Information: A5	Location Information	
Name: West Joe Aucoin Bayou	Parish: Iberia	
	Quad Name: Hammock Lake	
Priority: A	Quad Number: 2909118	
Site Alias: N/A	Mile Marker:	
Site Description: State Refuge part of Marsh Island Refuge	Managed (Y/N)?: Y - Wildlife Refuge	
Site Description. State Relage part of Marsh Island Relage	Latitude: 29° 37′ 42.548″ N	
	Longitude: 91° 51′ 55.569″ W	
Response Cor	nsiderations	
Site Strategy: Diversion Booming to Collection Point	Site Strategy Comments:	
Site Waterbody Type: Narrow Tidal Channel		
Current Wave Action: Current >1 kt		
Waterbody Opening: < 500 ft		
Resources	At Risk	
ESI Code: 10A	Resources At Risk Comments:	
ESI Description 10A: Salt- and brackish-water marshes	Sensitive Habitat	
Contact Info	ormation	
Contact: LDWF	Special Contact:	
Site Stat	Site Statistics	
Submitted By LDWF-DJ Garland and Cassidy Lejeune	State Submitter: LDWF/Lafourche Parish	
Submit Date: 2013.04.16	State Comments:	
Submit Date: 2013.04.16	State Comments:	

Site Information: B1	Location Information	
Name: Cypremort Point State Recreation Area	Parish: St. Mary	
	Quad Name: Hammock Lake	
Priority: B	Quad Number: 2909118	
Site Alias: N/A	Mile Marker:	
Site Description: State park/recreation area	Managed (Y/N)?: N	
Che 2000 phom Chare partitions and	Latitude: 29° 44′ 15.018″ N	
	Longitude: 91° 51′ 13.732″ W	
Response Cor	nsiderations	
Site Strategy: Deferred Action	Site Strategy Comments:	
Site Waterbody Type: Straight Coastline		
Current Wave Action: Breaking Waves >1.5 ft		
Waterbody Opening: Not Applicable		
Resources	At Risk	
ESI Code: 10A	Resources At Risk Comments:	
ESI Description 10A: Salt- and brackish-water marshes		
Contact Info	ormation	
Contact: N/A	Special Contact:	
Site Statistics		
Submitted By Preexisting Parish Assessment	State Submitter: DEQ/St. Mary Parish/DNR/CPRA	
Submit Date: 2012.03.13	State Comments: Point is in question by State	

St. Mary Hammock Lake 2909118 : N 29° 43' 33.878" N 91° 49' 17.366" W
Hammock Lake 2909118 : N 29° 43' 33.878" N 91° 49' 17.366" W
2909118 : N 29° 43' 33.878" N 91° 49' 17.366" W
: N 29° 43' 33.878" N 91° 49' 17.366" W
29° 43' 33.878" N 91° 49' 17.366" W
29° 43' 33.878" N 91° 49' 17.366" W
91° 49' 17.366" W
omments:
Risk Comments:
t:
: DEQ/ St Mary Parish/DNR/CPRA
s: State Concurs with Parish

Site Information: B3	Location Information	
Name: Mouth of Hammock Bayou (north)	Parish: St. Mary	
	Quad Name: Hammock Lake	
Priority: B	Quad Number: 2909118	
Site Alias: None	Mile Marker:	
Site Description: Sensitive Habitat	Managed (Y/N)?: N	
one bescription. Ochsilve Habitat	Latitude: 29° 42′ 48.316″ N	
	Longitude: 91° 51′ 41.177″ W	
Response Cor	nsiderations	
Site Strategy: Deflection Booming	Site Strategy Comments:	
Site Waterbody Type: Narrow Tidal Channel		
Current Wave Action: Current >1 kt		
Waterbody Opening: < 500 ft		
Resources	At Risk	
ESI Code: 10A	Resources At Risk Comments:	
ESI Description 10A: Salt- and brackish-water marshes		
Contact Information		
Contact: N/A	Special Contact:	
Site Statistics		
Submitted By Preexisting Parish Assessment	State Submitter: DEQ/ St Mary Parish/DNR/CPRA	
Submit Date: 2012.03.13	State Comments: State Concurs with Parish	

- Countract Econolaria 7 (10a Contingoney 1 lan	
Site Information: B4	Location Information
Name: Mouth of Hammock Bayou (central)	Parish: St. Mary
	Quad Name: Hammock Lake
Priority: B	Quad Number: 2909118
Site Alias: None	Mile Marker:
Site Description: Two inlets to be considered	Managed (Y/N)?: N
Olic Bescription: Two miles to be confidence	Latitude: 29° 42′ 48.082″ N
	Longitude: 91° 51′ 33.307″ W
Response Coi	nsiderations
Site Strategy: Deflection Booming	Site Strategy Comments:
Site Waterbody Type: Narrow Tidal Channel	
Current Wave Action: Current >1 kt	
Waterbody Opening: < 500 ft	
Resources	S At Risk
ESI Code: 10A	Resources At Risk Comments:
ESI Description 10A: Salt- and brackish-water marshes	Two inlets to be considered
Contact Inf	ormation
Contact: N/A	Special Contact:
Site Sta	tistics
Submitted By EOC	State Submitter: DEQ/ St Mary Parish/DNR/CPRA
Submit Date: 2012.10.01	State Comments: State Concurs with Parish



Southeast Louisiana Area Contingency Flan	Sensitive Site muck	
Site Information: A1	Location Information	
Name: Bayou 10 south Vermilion Bay	Parish: Vermilion	
	Quad Name: Hell Hole Bayou	
Priority: A	Quad Number: 2909232	
Site Alias: N/A	Mile Marker:	
O'th December of the Committies Habitat	Managed (Y/N)?: N	
Site Description: Sensitive Habitat	Latitude: 29° 37′ 29.830″ N	
	Longitude: 92° 02' 42.114" W	
Response Co	nsiderations	
Site Strategy: Exclusion Booming	Site Strategy Comments:	
Site Waterbody Type: Narrow Tidal Channel		
Current Wave Action: Currents <1 kt		
Waterbody Opening: < 500 ft		
Resource	s At Risk	
ESI Code: 10A	Resources At Risk Comments:	
ESI Description 10A: Salt- and brackish-water marshes	Sensitive Habitat	
Contact Information		
Contact: National Audubon Society	Special Contact:	
Site Statistics		
Submitted By DEQ-Shane Miller and Steve Lorio	State Submitter: DEQ-Shane Miller and Steve Lorio	
	State Commenter Sensitive Habitet	
Submit Date: 2013.04.16	State Comments: Sensitive Habitat	
	1	

Site Information: A2	Location Information	
Name: Bayou 03 south Vermilion Bay	Parish: Vermilion	
	Quad Name: Hell Hole Bayou	
Priority: A	Quad Number: 2909232	
Site Alias: N/A	Mile Marker:	
Site Description: State Area part of State Wildlife Refuge	Managed (Y/N)?: Y - Wildlife Refuge	
One Bescription: Otato Alloa part of State Whalle Holage	Latitude: 29° 37′ 21.103″ N	
	Longitude: 92° 05′ 03.173″ W	
Response Cor	nsiderations	
Site Strategy: Exclusion Booming	Site Strategy Comments:	
Site Waterbody Type: Narrow Tidal Channel		
Current Wave Action: Currents <1 kt		
Waterbody Opening: < 500 ft		
Resources	At Risk	
ESI Code: 10A	Resources At Risk Comments:	
ESI Description 10A: Salt- and brackish-water marshes	Sensitive Habitat	
Contact Inf	ormation	
Contact: LDWF	Special Contact:	
Site Statistics		
Submitted By DEQ-Shane Miller and Steve Lorio	State Submitter: DEQ-Shane Miller and Steve Lorio	
Submit Date: 2013.04.16	State Comments: Sensitive Habitat	

Site Information: A3	Location Information	
Name: Bayou 02 south Vermilion Bay	Parish: Vermilion	
	Quad Name: Hell Hole Bayou	
Priority: A	Quad Number: 2909232	
Site Alias: N/A	Mile Marker:	
Site Description: State Area part of State Wildlife Refuge	Managed (Y/N)?: Y - Wildlife Refuge	
Old Bossiphoni State / Heal part of Clase / Hame I tellage	Latitude: 29° 37′ 18.113″ N	
	Longitude: 92° 05' 09.151" W	
Response Cor	nsiderations	
Site Strategy: Exclusion Booming	Site Strategy Comments:	
Site Waterbody Type: Narrow Tidal Channel		
Current Wave Action: Currents <1 kt		
Waterbody Opening: < 500 ft		
Resources	At Risk	
ESI Code: 10A	Resources At Risk Comments:	
ESI Description 10A: Salt- and brackish-water marshes	Sensitive Habitat	
Contact Information		
Contact: LDWF	Special Contact:	
Site State	tistics	
Submitted By DEQ-Shane Miller and Steve Lorio	State Submitter: DEQ-Shane Miller and Steve Lorio	
Submit Date: 2013.04.16	State Comments: Sensitive Habitat	

Southeast Louisiana Area Contingency Flair	Sensitive Site muck
Site Information: A4	Location Information
Name: Bayou 09 south Vermilion Bay	Parish: Vermilion
	Quad Name: Hell Hole Bayou
Priority: A	Quad Number: 2909232
Site Alias: N/A	Mile Marker:
Site Description: State Area part of State Wildlife Refuge	Managed (Y/N)?: Y - Wildlife Refuge
Site Description. State Area part of State Wildlife Neruge	Latitude: 29° 37′ 17.254″ N
	Longitude: 92° 03′ 29.758″ W
Response Cor	siderations
Site Strategy: Exclusion Booming	Site Strategy Comments:
Site Waterbody Type: Narrow Tidal Channel	
Current Wave Action: Currents <1 kt	
Waterbody Opening: < 500 ft	
Resources	At Risk
ESI Code: 10A	Resources At Risk Comments:
ESI Description 10A: Salt- and brackish-water marshes	Sensitive Habitat
Contact Information	
Contact: LDWF	Special Contact:
Site Statistics	
Submitted By DEQ-Shane Miller and Steve Lorio	State Submitter: DEQ-Shane Miller and Steve Lorio
Out. 12 Page 0040 04 40	State Comments: Sensitive Habitat
Submit Date: 2013.04.16	

Site Information: A5	Location Information
Name: Bayou 04 south Vermilion Bay	Parish: Vermilion
	Quad Name: Hell Hole Bayou
Priority: A	Quad Number: 2909232
Site Alias: N/A	Mile Marker:
Site Description: State Area part of State Wildlife Refuge	Managed (Y/N)?: Y - Wildlife Refuge
One Description. Otate Allea part of State Whalle Relage	Latitude: 29° 37′ 16.741″ N
	Longitude: 92° 04′ 43.707″ W
Response Cor	nsiderations
Site Strategy: Deflection Booming	Site Strategy Comments:
Site Waterbody Type: Narrow Tidal Channel	
Current Wave Action: Current >1 kt	
Waterbody Opening: < 500 ft	
Resources	At Risk
ESI Code: 10A	Resources At Risk Comments:
ESI Description 10A: Salt- and brackish-water marshes	Sensitive Habitat
Contact Information	
Contact: LDWF	Special Contact:
Site Statistics	
Submitted By DEQ-Shane Miller and Steve Lorio	State Submitter: DEQ-Shane Miller and Steve Lorio
Submit Date: 2013.04.16	State Comments: Sensitive Habitat

Southeast Louisiana Area Contingency Flair	Sensitive Site muck
Site Information: A6	Location Information
Name: Bayou 08 south Vermilion Bay	Parish: Vermilion
	Quad Name: Hell Hole Bayou
Priority: A	Quad Number: 2909232
Site Alias: N/A	Mile Marker:
Site Description: State Area part of State Wildlife Refuge	Managed (Y/N)?: Y - Wildlife Refuge
State Description. State Area part of State Wildlife Reluge	Latitude: 29° 37′ 14.942″ N
	Longitude: 92° 03' 40.152" W
Response Cor	nsiderations
Site Strategy: Exclusion Booming	Site Strategy Comments:
Site Waterbody Type: Narrow Tidal Channel	
Current Wave Action: Currents <1 kt	
Waterbody Opening: < 500 ft	
Resources	At Risk
ESI Code: 10A	Resources At Risk Comments:
ESI Description 10A: Salt- and brackish-water marshes	Sensitive Habitat
Contact Information	
Contact: LDWF	Special Contact:
Site Statistics	
Submitted By DEQ-Shane Miller and Steve Lorio	State Submitter: DEQ-Shane Miller and Steve Lorio
	State Comments: Sensitive Habitat
Submit Date: 2013.04.16	

Southeast Louisiana Area Contingency Flan	Sensitive Site muck
Site Information: A7	Location Information
Name: Bayou 07 south Vermilion Bay	Parish: Vermilion
	Quad Name: Hell Hole Bayou
Priority: A	Quad Number: 2909232
Site Alias: N/A	Mile Marker:
Site Description: State Area part of State Wildlife Refuge	Managed (Y/N)?: Y - Wildlife Refuge
State Description. State Area part of State Wildlife Reluge	Latitude: 29° 37′ 12.956″ N
	Longitude: 92° 03′ 43.551″ W
Response Cor	siderations
Site Strategy: Exclusion Booming	Site Strategy Comments:
Site Waterbody Type: Narrow Tidal Channel	
Current Wave Action: Currents <1 kt	
Waterbody Opening: < 500 ft	
Resources	At Risk
ESI Code: 10A	Resources At Risk Comments:
ESI Description 10A: Salt- and brackish-water marshes	Sensitive Habitat
Contact Information	
Contact: LDWF	Special Contact:
Site Statistics	
Submitted By DEQ-Shane Miller and Steve Lorio	State Submitter: DEQ-Shane Miller and Steve Lorio
Out. 12 Page 0040 04 40	State Comments: Sensitive Habitat
Submit Date: 2013.04.16	

Location Information	
Parish: Vermilion	
Quad Name: Hell Hole Bayou	
Quad Number: 2909232	
Mile Marker:	
Managed (Y/N)?: Y - Wildlife Refuge	
Latitude: 29° 37′ 12.349″ N	
Longitude: 92° 04' 25.394" W	
nsiderations	
Site Strategy Comments:	
s At Risk	
Resources At Risk Comments:	
Sensitive Habitat	
formation	
Special Contact:	
Site Statistics	
State Submitter: DEQ-Shane Miller and Steve Lorio	
State Comments: Sensitive Habitat	

Southeast Louisiana Area Contingency Flan	Sensitive Site index
Site Information: A9	Location Information
Name: Bayou 06 south Vermilion Bay	Parish: Vermilion
	Quad Name: Hell Hole Bayou
Priority: A	Quad Number: 2909232
Site Alias: N/A	Mile Marker:
Site Description: Sensitive Habitat	Managed (Y/N)?: N
Site Description. Sensitive Habitat	Latitude: 29° 37′ 09.000″ N
	Longitude: 92° 04' 00.076" W
Response Co	nsiderations
Site Strategy: Exclusion Booming	Site Strategy Comments:
Site Waterbody Type: Narrow Tidal Channel	
Current Wave Action: Currents <1 kt	
Waterbody Opening: < 500 ft	
Resource	s At Risk
ESI Code: 10A	Resources At Risk Comments:
ESI Description 10A: Salt- and brackish-water marshes	Sensitive Habitat
Contact Information	
Contact: N/A	Special Contact:
Site Statistics	
Submitted By DEQ-Shane Miller and Steve Lorio	State Submitter: DEQ-Shane Miller and Steve Lorio
Submit Date: 2013.04.16	State Comments: Sensitive Habitat
20.000	

Site Information: A10	Location Information
Name: Hog Bayou Inlet at Vermilion Bay	Parish: Vermilion
	Quad Name: Hell Hole Bayou
Priority: A	Quad Number: 2909232
Site Alias: N/A	Mile Marker:
Site Description: State Area part of State Wildlife Refuge	Managed (Y/N)?: Y - Wildlife Refuge
One Description. Otate Area part of State Wilding Reliage	Latitude: 29° 37′ 05.124″ N
	Longitude: 92° 06′ 46.363″ W
Response Cor	nsiderations
Site Strategy: Deflection Booming	Site Strategy Comments:
Site Waterbody Type: Narrow Tidal Channel	
Current Wave Action: Current >1 kt	
Waterbody Opening: < 500 ft	
Resources	At Risk
ESI Code: 10A	Resources At Risk Comments:
ESI Description 10A: Salt- and brackish-water marshes	Sensitive habitat
Contact Info	ormation
Contact: LDWF	Special Contact:
Site Statistics	
Submitted By LDWF-DJ Garland and Cassidy Lejeune	State Submitter: LDWF/Lafourche Parish
Submit Date: 2013.04.16	State Comments:

- Courteast Ecololaria 7 (10a Contingoney 1 lair		
Site Information: A11	Location Information	
Name: Bayou 01 south Vermilion Bay	Parish: Vermilion	
	Quad Name: Hell Hole Bayou	
Priority: A	Quad Number: 2909232	
Site Alias: N/A	Mile Marker:	
Site Description: State Area part of State Wildlife Refuge	Managed (Y/N)?: Y - Wildlife Refuge	
One 2000 phone cano man panto o cano mano menage	Latitude: 29° 37′ 03.855″ N	
	Longitude: 92° 05′ 37.623″ W	
Response Cor	nsiderations	
Site Strategy: Deflection Booming	Site Strategy Comments:	
Site Waterbody Type: Narrow Tidal Channel		
Current Wave Action: Current >1 kt		
Waterbody Opening: < 500 ft		
Resources	S At Risk	
ESI Code: 10A	Resources At Risk Comments:	
ESI Description 10A: Salt- and brackish-water marshes	Sensitive Habitat	
Contact Inf	ormation	
Contact: LDWF	Special Contact:	
Site Statistics		
Submitted By DEQ-Shane Miller and Steve Lorio	State Submitter: DEQ-Shane Miller and Steve Lorio	
Submit Date: 2013.04.16	State Comments: Sensitive Habitat	

Southeast Louisiana Area Contingency Flan	Sensitive Site index
Site Information: A12	Location Information
Name: Bird Rookery SW Pass	Parish: Vermilion
	Quad Name: Hell Hole Bayou
Priority: A	Quad Number: 2909232
Site Alias: None	Mile Marker:
Site Description: Wading bird rookery	Managed (Y/N)?: N
Site Description. Wading bird rookery	Latitude: 29° 35′ 39.893″ N
	Longitude: 92° 02′ 16.964″ W
Response Cor	nsiderations
Site Strategy: Deferred Action	Site Strategy Comments:
Site Waterbody Type: Straight Coastline	
Current Wave Action: Breaking Waves >1.5 ft	
Waterbody Opening: Not Applicable	
Resources	At Risk
ESI Code: 10D	Resources At Risk Comments:
ESI Description 10D: Scrub-shrub wetlands	Wading bird rookery
Contact Inf	ormation
Contact: National Audubon Society	Special Contact:
Site Statistics	
Submitted By Preexisting Parish Assessment	State Submitter: DEQ/Vermilion Parish/LDWF/DNR/CPRA
Submit Date: 2012.03.13	State Comments: Agencies Concur with point

Southeast Louisiana Area Contingency Flair	Sensitive Site index
Site Information: A13	Location Information
Name: Shell Reefs SW Pass / Island in Vermilion Bay	Parish: Vermilion
	Quad Name: Hell Hole Bayou
Priority: A	Quad Number: 2909232
Site Alias: N/A	Mile Marker:
Site Description: Bird nesting area	Managed (Y/N)?: N
Site Description. Bird flesting area	Latitude: 29° 35′ 30.588″ N
	Longitude: 92° 01′ 24.911″ W
Response Co	nsiderations
Site Strategy: Deferred Action	Site Strategy Comments:
Site Waterbody Type: Straight Coastline	-
Current Wave Action: Breaking Waves >1.5 ft	<u>-</u>
	<u> </u>
Waterbody Opening: Not Applicable	
Resources	s At Risk
ESI Code: 10A	Resources At Risk Comments:
ESI Description 10A: Salt- and brackish-water marshes	Loafing and nesting area for a variety of bird species
Contact Inf	ormation
Contact: LDWF	Special Contact:
Site Statistics	
Submitted By LDWF-DJ Garland and Cassidy Lejeune	State Submitter: LDWF/Lafourche Parish
	State Commenter
Submit Date: 2013.04.16	State Comments:
	<u> </u>

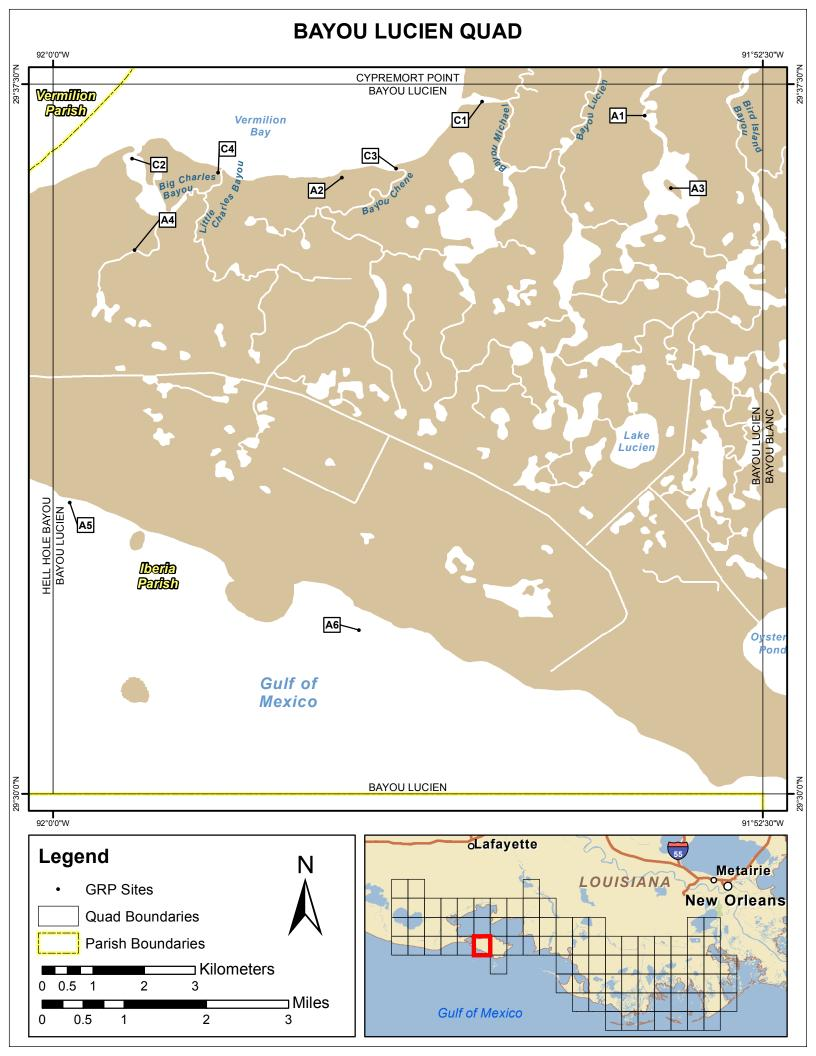
Site Information: A14	Location Information
Name: Lighthouse Point / Island	Parish: Iberia
	Quad Name: Hell Hole Bayou
Priority: A	Quad Number: 2909232
Site Alias: N/A	Mile Marker:
Site Description: State Refuge part of Marsh Island Refuge	Managed (Y/N)?: Y - Wildlife Refuge
One Bosonphom Clare Nortage part of major locality Nortage	Latitude: 29° 34′ 39.766″ N
	Longitude: 92° 01′ 55.797″ W
Response Cor	nsiderations
Site Strategy: Deferred Action	Site Strategy Comments:
Site Waterbody Type: Straight Coastline	
Current Wave Action: Breaking Waves >1.5 ft	
Waterbody Opening: Not Applicable	
Resources	At Risk
ESI Code: 6A	Resources At Risk Comments:
ESI Description 6A: Gravel beaches	Tern nesting area
Contact Information	
Contact: LDWF	Special Contact:
Site Statistics	
Submitted By LDWF-DJ Garland and Cassidy Lejeune	State Submitter: LDWF/Lafourche Parish
Submit Date: 2013.04.16	State Comments:

Southeast Louisiana Area Contingency Flan	Sensitive Site index	
Site Information: B1	Location Information	
Name: Portage Lake Primary Inlet	Parish: Vermilion	
	Quad Name: Hell Hole Bayou	
Priority: B	Quad Number: 2909232	
Site Alias: None	Mile Marker:	
Site Description, State Area part of State Wildlife Defuga	Managed (Y/N)?: Y - Wildlife Refuge	
Site Description: State Area part of State Wildlife Refuge	Latitude: 29° 36′ 47.325″ N	
	Longitude: 92° 05′ 59.802″ W	
Response Cor	nsiderations	
Site Strategy: Deflection Booming	Site Strategy Comments:	
Site Waterbody Type: Narrow Tidal Channel		
Current Wave Action: Current >1 kt		
Waterbody Opening: < 500 ft		
Resources	At Risk	
ESI Code: 10A	Resources At Risk Comments:	
ESI Description 10A: Salt- and brackish-water marshes	Sensitive habitat / Paul J. Rainey Sanctuary	
Contact Information		
Contact: LDWF	Special Contact:	
Site Statistics		
Submitted By Rebecca Broussard	State Submitter: DEQ/Vermilion Parish/LDWF/DNR/CPRA	
Submit Date: 2012.09.12	State Comments: Agencies Concur with point	

Site Information: B2	Location Information	
Name: Canal	Parish: Vermilion	
	Quad Name: Hell Hole Bayou	
Priority: B	Quad Number: 2909232	
Site Alias: None	Mile Marker:	
Site Description: Primary Inlet	Managed (Y/N)?: Y - Wildlife Area	
Ole Besonption: Timely mot	Latitude: 29° 35′ 37.552″ N	
	Longitude: 92° 04′ 14.608″ W	
Response Cor	nsiderations	
Site Strategy: Exclusion Booming	Site Strategy Comments:	
Site Waterbody Type: Narrow Tidal Channel		
Current Wave Action: Currents <1 kt		
Waterbody Opening: < 500 ft		
Resources	S At Risk	
ESI Code: 10A	Resources At Risk Comments:	
ESI Description 10A: Salt- and brackish-water marshes	Paul Rainey Sanctuary	
Contact Information		
Contact: National Audubon Society	Special Contact:	
Site Statistics		
Submitted By Rebecca Broussard	State Submitter: DEQ/Vermilion Parish/LDWF/DNR/CPRA	
Submit Date: 2012.09.12	State Comments: Agencies Concur with point	

Decation Information Iberia Hell Hole Bayou 2909232 P: Y - Wildlife Area 29° 35' 36.434" N 92° 00' 31.330" W		
Hell Hole Bayou 2909232 P: Y - Wildlife Area 29° 35' 36.434" N 92° 00' 31.330" W		
2909232 P: Y - Wildlife Area 29° 35' 36.434" N 92° 00' 31.330" W		
P: Y - Wildlife Area 29° 35' 36.434" N 92° 00' 31.330" W		
29° 35' 36.434" N 92° 00' 31.330" W		
29° 35' 36.434" N 92° 00' 31.330" W		
92° 00' 31.330" W		
omments:		
Risk Comments:		
at - many small inlets to refuge marshes		
Contact Information		
t:		
Site Statistics		
r: DEQ/lberia Parish/LDWF/DNR/CPRA		
ts: Agencies concur with point		
3		

unleast Louisiana Area Contingency Flan		
Site Information: C2	Location Information	
Name: Lighthouse Point	Parish: Iberia	
	Quad Name: Hell Hole Bayou	
Priority: C	Quad Number: 2909232	
Site Alias: None	Mile Marker:	
Site Description: Sensitive Habitat	Managed (Y/N)?: Y - Wildlife Area	
Site Description. Sensitive Habitat	Latitude: 29° 34′ 58.154″ N	
	Longitude: 92° 01′ 33.766″ W	
Response C	onsiderations	
Site Strategy: Deferred Action	Site Strategy Comments:	
Site Waterbody Type: Straight Coastline		
Current Wave Action: Breaking Waves >1.5 ft		
Waterbody Opening: Not Applicable		
Waterbody Opening. Not Applicable		
Resourc	es At Risk	
ESI Code:	Resources At Risk Comments:	
ESI Description	Sensitive habitat - many small inlets to refuge marshes	
Contact Information		
Contact: LDWF	Special Contact:	
Site Statistics		
Submitted By Prescott Marshall	State Submitter: DEQ/Iberia Parish/LDWF/DNR/CPRA	
	State Commenter Agencies concur with point	
Submit Date: 2012.09.12	State Comments: Agencies concur with point	
	I	



Countried Continued Continued Trial		
Site Information: A1	Location Information	
Name: Small Bird Island in Platte Bayou	Parish: Iberia	
	Quad Name: Bayou Lucien	
Priority: A	Quad Number: 2909125	
Site Alias: N/A	Mile Marker:	
Site Description: State Refuge part of Marsh Island Refuge	Managed (Y/N)?: Y - Wildlife Refuge	
One Description. Otato Norugo part of Maron Iolana Norugo	Latitude: 29° 37′ 10.229″ N	
	Longitude: 91° 53′ 44.794″ W	
Response Cor	nsiderations	
Site Strategy: Deflection Booming	Site Strategy Comments:	
Site Waterbody Type: Straight Coastline		
Current Wave Action: Breaking Waves <1.5 ft		
Waterbody Opening: Not Applicable		
Resources	At Risk	
ESI Code: 10A	Resources At Risk Comments:	
ESI Description 10A: Salt- and brackish-water marshes	Bird nesting island - gulls, skimmers, and terns	
Contact Information		
Contact: LDWF	Special Contact:	
Site Statistics		
Submitted By LDWF-DJ Garland and Cassidy Lejeune	State Submitter: LDWF/Lafourche Parish	
Submit Date: 2013.04.16	State Comments:	

Southeast Louisiana Area Contingency Flan		
Site Information: A2	Location Information	
Name: West Bayou Chene / Multiple Tidal Inlets	Parish: Iberia	
	Quad Name: Bayou Lucien	
Priority: A	Quad Number: 2909125	
Site Alias: N/A	Mile Marker:	
Site Description: State Refuge part of Marsh Island Refuge	Managed (Y/N)?: Y - Wildlife Refuge	
One Description. Otate Neruge part of Marsh Island Neruge	Latitude: 29° 36′ 30.717″ N	
	Longitude: 91° 56′ 56.736″ W	
Response Cor	nsiderations	
Site Strategy: Deflection Booming	Site Strategy Comments:	
Site Waterbody Type: Narrow Tidal Channel		
Current Wave Action: Current >1 kt		
Waterbody Opening: < 500 ft		
Resources At Risk		
ESI Code: 10A	Resources At Risk Comments:	
ESI Description 10A: Salt- and brackish-water marshes	Sensitive habitat	
Contact Information		
Contact: LDWF	Special Contact:	
Site Statistics		
Submitted By LDWF-DJ Garland and Cassidy Lejeune	State Submitter: LDWF/Lafourche Parish/LDEQ	
Submit Date: 2013.04.16	State Comments:	

Lo Parish:	cation Information	
Parish:		
	Iberia	
Quad Name:	Bayou Lucien	
Quad Number:	2909125	
Mile Marker:		
Managed (Y/N)?:	Y - Wildlife Refuge	
Latitude:	29° 36' 24.084" N	
Longitude:	91° 53' 28.167" W	
nsiderations		
Site Strategy Co	mments:	
1		
s At Risk		
Resources At R	isk Comments:	
Bird nesting islar	nd - gulls, skimmers, and terns	
Contact Information		
Special Contact		
Site Statistics		
State Submitter:	LDWF/Lafourche Parish	
State Comments	: :	
	Quad Number: Mile Marker: Managed (Y/N)?: Latitude: Longitude: Site Strategy Co Site Strategy Co	

Site Information: A4	Location Information	
Name: Big Charles Bayou	Parish: Iberia	
	Quad Name: Bayou Lucien	
Priority: A	Quad Number: 2909125	
Site Alias: N/A	Mile Marker:	
Site Description: State Refuge part of Marsh Island Refuge	Managed (Y/N)?: Y - Wildlife Refuge	
State Neruge part of Marsh Island Keruge	Latitude: 29° 35′ 45.030″ N	
	Longitude: 91° 59′ 08.389″ W	
Response Cor	nsiderations	
Site Strategy: Deflection Booming	Site Strategy Comments:	
Site Waterbody Type: Narrow Tidal Channel		
Current Wave Action: Current >1 kt		
Waterbody Opening: < 500 ft		
Resources At Risk		
ESI Code: 10A	Resources At Risk Comments:	
ESI Description 10A: Salt- and brackish-water marshes	Wading bird nesting colony	
Contact Information		
Contact: LDWF	Special Contact:	
Site Statistics		
Submitted By LDWF-DJ Garland and Cassidy Lejeune	State Submitter: LDWF/Lafourche Parish	
Submit Date: 2013.04.16	State Comments:	

Southeast Louisiana Area Contingency Flan		
Site Information: A5	Location Information	
Name: Sandy Beach	Parish: Iberia	
	Quad Name: Bayou Lucien	
Priority: A	Quad Number: 2909125	
Site Alias: None	Mile Marker:	
Site Description: Sensitive Habitat	Managed (Y/N)?: Y - Wildlife Area	
Site Description. Sensitive Habitat	Latitude: 29° 33′ 04.755″ N	
	Longitude: 91° 59' 49.524" W	
Response Cor	nsiderations	
Site Strategy: Deferred Action	Site Strategy Comments:	
Site Waterbody Type: Straight Coastline		
Current Wave Action: Breaking Waves >1.5 ft		
Waterbody Opening: Not Applicable		
Resources	At Risk	
ESI Code : 10A/5/2A	Resources At Risk Comments:	
ESI Description 10A: Salt- and brackish-water marshes / 5: Mixed sand and gravel beaches / 2A: Exposed Wave-cut Platform in clay	Wilson Plover	
Contact Information		
Contact: N/A	Special Contact:	
Site Statistics		
Submitted By LDWF-DJ Garland and Cassidy Lejeune	State Submitter: LDWF/Lafourche Parish	
Submit Date: 2013.04.16	State Comments:	

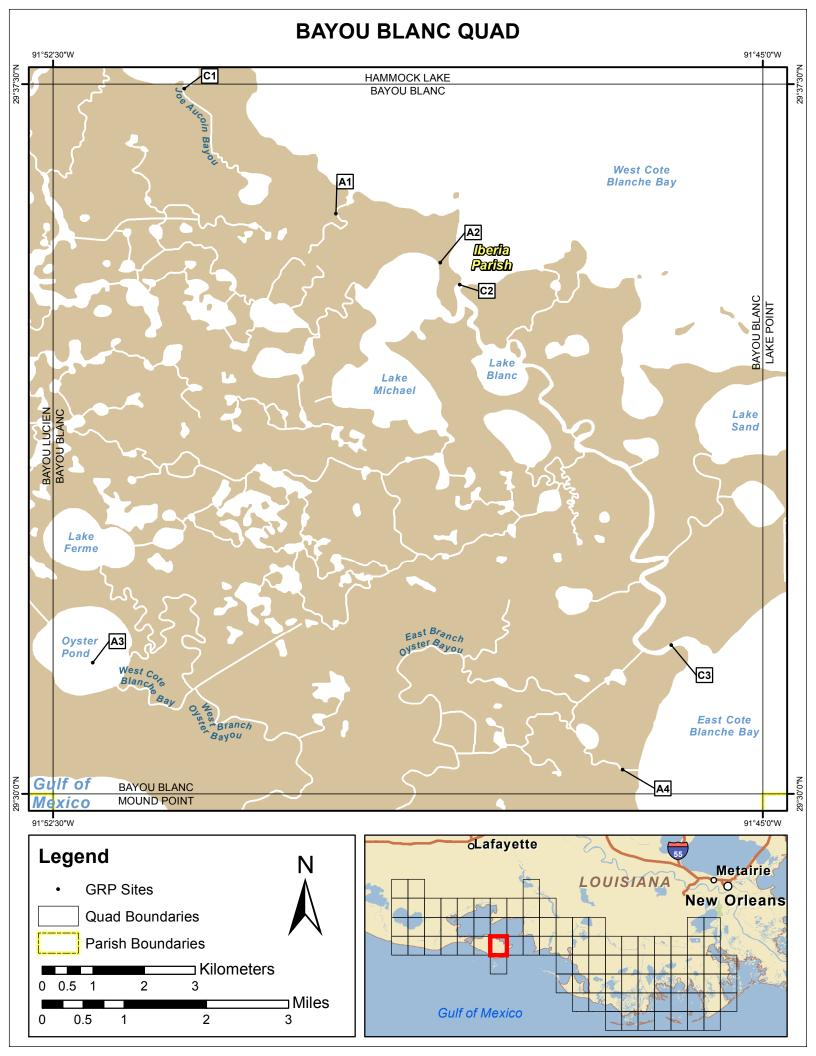
Site Information: A6	Location Information	
Name: Exposed shell reefs / Island at GOM	Parish: Iberia	
	Quad Name: Bayou Lucien	
Priority: A	Quad Number: 2909125	
Site Alias: N/A	Mile Marker:	
Site Description. State Defuge just court of March Island	Managed (Y/N)?: N	
Site Description: State Refuge just south of Marsh Island Refuge shoreline	Latitude: 29° 31′ 43.838″ N	
	Longitude: 91° 56′ 46.135″ W	
Response Co	nsiderations	
Site Strategy: Deferred Action	Site Strategy Comments:	
Site Waterbody Type: Straight Coastline		
Current Wave Action: Breaking Waves >1.5 ft		
Waterbody Opening: Not Applicable		
Resources	s At Risk	
ESI Code:	Resources At Risk Comments:	
ESI Description	Bird loafing area	
Contact Information		
Contact: LDWF	Special Contact:	
Site Statistics		
Submitted By LDWF-DJ Garland and Cassidy Lejeune	State Submitter: LDWF/Lafourche Parish	
Submit Date: 2013.04.16	State Comments:	

Southeast Louisiana Area Contingency Flan	Sensitive Site index
Site Information: C1	Location Information
Name: Entrance to Bayou Michael from Vermilion Bay	Parish: Iberia
	Quad Name: Bayou Lucien
Priority: C	Quad Number: 2909125
Site Alias: None	Mile Marker:
Site Description: State Refuge part of Marsh Island Refuge	Managed (Y/N)?: Y - Wildlife Refuge
Site Description: State Reluge part of Marsh Island Reluge	Latitude: 29° 37′ 19.180″ N
	Longitude: 91° 55′ 28.007″ W
Response Cor	siderations
Site Strategy: Deflection Booming	Site Strategy Comments:
Site Waterbody Type: Narrow Tidal Channel	
Current Wave Action: Current >1 kt	
Waterbody Opening: 500-1000 ft	
Resources	At Risk
ESI Code: 10A	Resources At Risk Comments:
ESI Description 10A: Salt- and brackish-water marshes	Sensitive habitat / Marshland and fisheries
Contact Information	
Contact: LDWF	Special Contact:
Site Statistics	
Submitted By Prescott Marshall	State Submitter: DEQ/Iberia Parish/LDWF/DNR/CPRA
	State Comments: Agencies concur with point
Submit Date: 2012.09.12	State Comments. Agencies concur with point

Location Information	
Parish: Iberia	
Quad Name: Bayou Lucien	
Quad Number: 2909125	
Mile Marker:	
Managed (Y/N)?: Y - Wildlife Refuge	
Latitude: 29° 36′ 42.903″ N	
Longitude: 91° 59' 10.002" W	
nsiderations	
Site Strategy Comments:	
s At Risk	
Resources At Risk Comments:	
Sensitive habitat / Marshland and fisheries	
formation	
Special Contact:	
Site Statistics	
State Submitter: DEQ/Iberia Parish/LDWF/DNR/CPRA	
State Comments: Agencies concur with point	

Location Information	
Parish: Iberia	
Quad Name: Bayou Lucien	
Quad Number: 2909125	
Mile Marker:	
Managed (Y/N)?: Y - Wildlife Refuge	
Latitude: 29° 36′ 36.487″ N	
Longitude: 91° 56′ 22.591″ W	
nsiderations	
Site Strategy Comments:	
s At Risk	
Resources At Risk Comments:	
Sensitive habitat / Marshland and fisheries	
formation	
Special Contact:	
Site Statistics	
State Submitter: DEQ/Iberia Parish/LDWF/DNR/CPRA	
State Comments: Agencies concur with point	

Location Information	
Parish: Iberia	
Quad Name: Bayou Lucien	
Quad Number: 2909125	
Mile Marker:	
Managed (Y/N)?: Y - Wildlife Refuge	
Latitude: 29° 36′ 33.884″ N	
Longitude: 91° 58′ 15.252″ W	
nsiderations	
Site Strategy Comments:	
s At Risk	
Resources At Risk Comments:	
Sensitive habitat / Marshland and fisheries	
ormation	
Special Contact:	
Site Statistics	
State Submitter: DEQ/lberia Parish/LDWF/DNR/CPRA	
State Comments: Agencies concur with point	



Site Information: A1	Location Information
Name: Gordy Lake Bayou at West Cote Blanche Bay	Parish: Iberia
	Quad Name: Bayou Blanc
Priority: A	Quad Number: 2909126
Site Alias: N/A	Mile Marker:
Site Description: State Refuge part of Marsh Island Refuge	Managed (Y/N)?: Y - Wildlife Refuge
Olic Bescription: Otato Nortago part of Maron Iolana Nortago	Latitude: 29° 36′ 08.094″ N
	Longitude: 91° 49′ 30.566″ W
Response Cor	nsiderations
Site Strategy: Deflection Booming	Site Strategy Comments:
Site Waterbody Type: Narrow Tidal Channel	
Current Wave Action: Current >1 kt	
Waterbody Opening: < 500 ft	
Resources	At Risk
ESI Code: 10A	Resources At Risk Comments:
ESI Description 10A: Salt- and brackish-water marshes	Sensitive habitat
Contact Inf	ormation
Contact: LDWF	Special Contact:
Site State	tistics
Submitted By LDWF-DJ Garland and Cassidy Lejeune	State Submitter: LDWF/Lafourche Parish/LDEQ
Submit Date: 2013.04.16	State Comments:

Location Information Parish: Iberia
Parish: Iberia
Quad Name: Bayou Blanc
Quad Number: 2909126
Mile Marker:
Managed (Y/N)?: Y - Wildlife Refuge
Latitude: 29° 35′ 37.065″ N
Longitude: 91° 48′ 24.520″ W
nsiderations
Site Strategy Comments:
s At Risk
Resources At Risk Comments:
Skimmer and tern nesting colony
formation
Special Contact:
tistics
State Submitter: DEQ/Iberia Parish/LDWF/DNR/CPRA
State Comments: Agencies concur with point

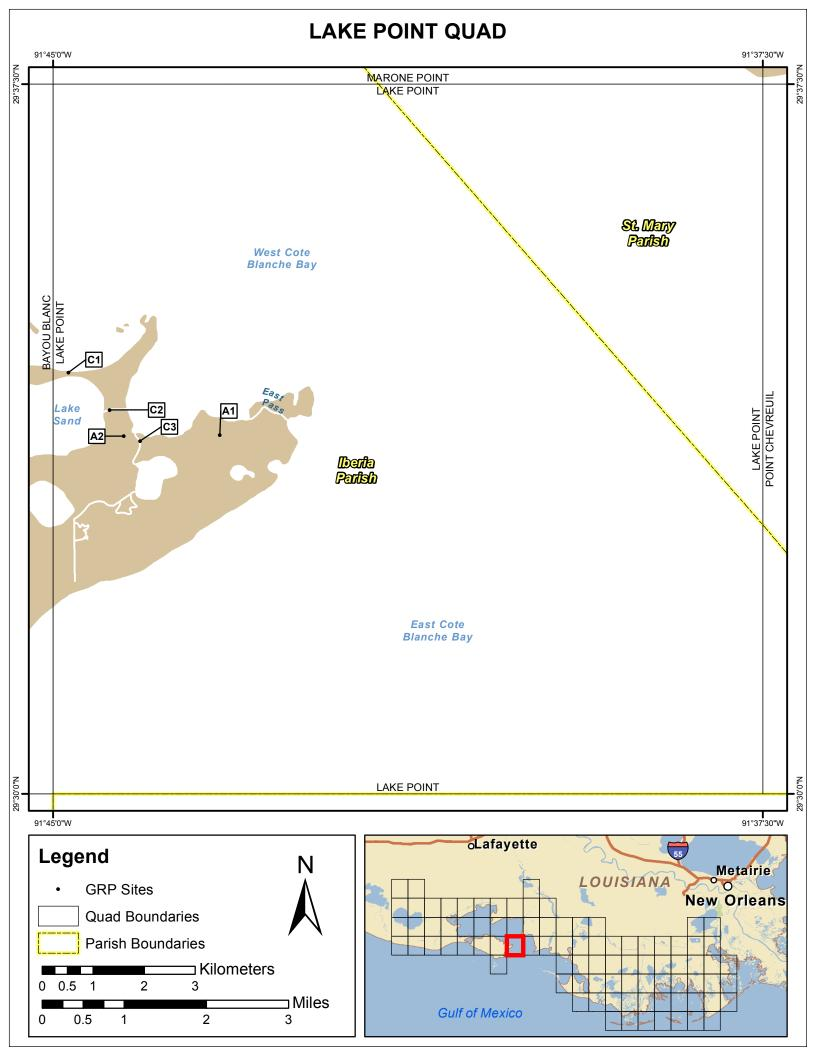
Site Information: A3	Location Information
Name: Loafing/Nesting Birds Island in Oyster Lake	Parish: Iberia
	Quad Name: Bayou Blanc
Priority: A	Quad Number: 2909126
Site Alias: N/A	Mile Marker:
Site Description: State Refuge part of Marsh Island Refuge	Managed (Y/N)?: Y - Wildlife Refuge
One Boomphom Ctate Herage part of Maron Joiana Herage	Latitude: 29° 31′ 23.180″ N
	Longitude: 91° 52′ 04.830″ W
Response Cor	nsiderations
Site Strategy: Deferred Action	Site Strategy Comments:
Site Waterbody Type: Straight Coastline	
Current Wave Action: Breaking Waves >1.5 ft	
Waterbody Opening: Not Applicable	
Resources	s At Risk
ESI Code:	Resources At Risk Comments:
ESI Description	Seabird loafing area
Contact Information	
Contact: LDWF	Special Contact:
Site Statistics	
Submitted By LDWF-DJ Garland and Cassidy Lejeune	State Submitter: LDWF/Lafourche Parish
Submit Date: 2013.04.16	State Comments:

Location Information
Parish: Iberia
Quad Name: Bayou Blanc
Quad Number: 2909126
Mile Marker:
Managed (Y/N)?: Y - Wildlife Refuge
Latitude: 29° 30′ 15.450″ N
Longitude: 91° 46' 28.848" W
nsiderations
Site Strategy Comments:
s At Risk
Resources At Risk Comments:
Sensitive habitat - inlet to prime waterfowl habitat
formation
Special Contact:
tistics
State Submitter: LDWF/Lafourche Parish
State Comments:

Cita Information	
Site Information: C1	Location Information
Name: Joe Aucoin Bayou entrance at West Cote Blanche Bay (drilling channel)	Parish: Iberia
	Quad Name: Bayou Blanc
Priority: C	Quad Number: 2909126
Site Alias: None	Mile Marker:
Site Description: State Refuge part of Marsh Island Refuge	Managed (Y/N)?: Y - Wildlife Refuge
στο 2 - 2 - 2 - 2 - 2 - 2 - 2 - 2 - 2 - 2	Latitude: 29° 37′ 27.194″ N
	Longitude: 91° 51′ 06.857" W
Response Con	siderations
Site Strategy: Deflection Booming	Site Strategy Comments:
Site Waterbody Type: Narrow Tidal Channel	
Current Wave Action: Current >1 kt	
Waterbody Opening: < 500 ft	
Resources	At Risk
ESI Code: 10A	Resources At Risk Comments:
ESI Description 10A: Salt- and brackish-water marshes	Sensitive habitat / Marshland and fisheries
Contact Info	ormation
Contact: LDWF	Special Contact:
Site Statistics	
Submitted By Prescott Marshall	State Submitter: DEQ/Iberia Parish/LDWF/DNR/CPRA
Submit Date: 2012.09.12	State Comments: Agencies concur with point
Site Stat Submitted By Prescott Marshall	istics State Submitter: DEQ/Iberia Parish/LDWF/DNR/CPF

Southeast Louisiana Area Contingency Flan	Sensitive Site index
Site Information: C2	Location Information
Name: Worm Cove	Parish: Iberia
	Quad Name: Bayou Blanc
Priority: C	Quad Number: 2909126
Site Alias: None	Mile Marker:
Site Description: State Refuge part of Marsh Island Refuge	Managed (Y/N)?: Y - Wildlife Refuge
One Description. Otate Noruge part of Marsh Island Noruge	Latitude: 29° 35′ 22.865″ N
	Longitude: 91° 48′ 12.102" W
Response Cor	nsiderations
Site Strategy: Deflection Booming	Site Strategy Comments:
Site Waterbody Type: Narrow Tidal Channel	
Current Wave Action: Current >1 kt	
Waterbody Opening: 500-1000 ft	
Resources	s At Risk
ESI Code: 10A	Resources At Risk Comments:
ESI Description 10A: Salt- and brackish-water marshes	Sensitive habitat / Marshland and fisheries
Contact Inf	ormation
Contact: LDWF	Special Contact:
Site Statistics	
Submitted By Prescott Marshall	State Submitter: DEQ/Iberia Parish/LDWF/DNR/CPRA
	State Commenter Agencies consumith a sint
Submit Date: 2012.09.12	State Comments: Agencies concur with point

Southeast Louisiana Area Contingency Flair	Sensitive Site index
Site Information: C3	Location Information
Name: Bayou Blanc at GOM	Parish: Iberia
	Quad Name: Bayou Blanc
Priority: C	Quad Number: 2909126
Site Alias: None	Mile Marker:
Site Description: State Refuge part of Marsh Island Refuge	Managed (Y/N)?: Y - Wildlife Refuge
One Description. Otate Neruge part of Marsh Island Neruge	Latitude: 29° 31′ 34.302″ N
	Longitude: 91° 45′ 57.974″ W
Response Cor	nsiderations
Site Strategy: Deferred Action	Site Strategy Comments:
Site Waterbody Type: Entrance to Bays, etc	
Current Wave Action: Breaking Waves >1.5 ft	
Waterbody Opening: < 500 ft	
Resources	At Risk
ESI Code: 10A/2A	Resources At Risk Comments:
ESI Description 10A: Salt- and brackish-water marshes / 2A: Exposed Wave-cut Platform in clay	Sensitive habitat / Marshland and fisheries
Contact Info	ormation
Contact: LDWF	Special Contact:
Site Statistics	
Submitted By Prescott Marshall	State Submitter: DEQ/Iberia Parish/LDWF/DNR/CPRA
Submit Date: 2012.09.12	State Comments: Agencies concur with point



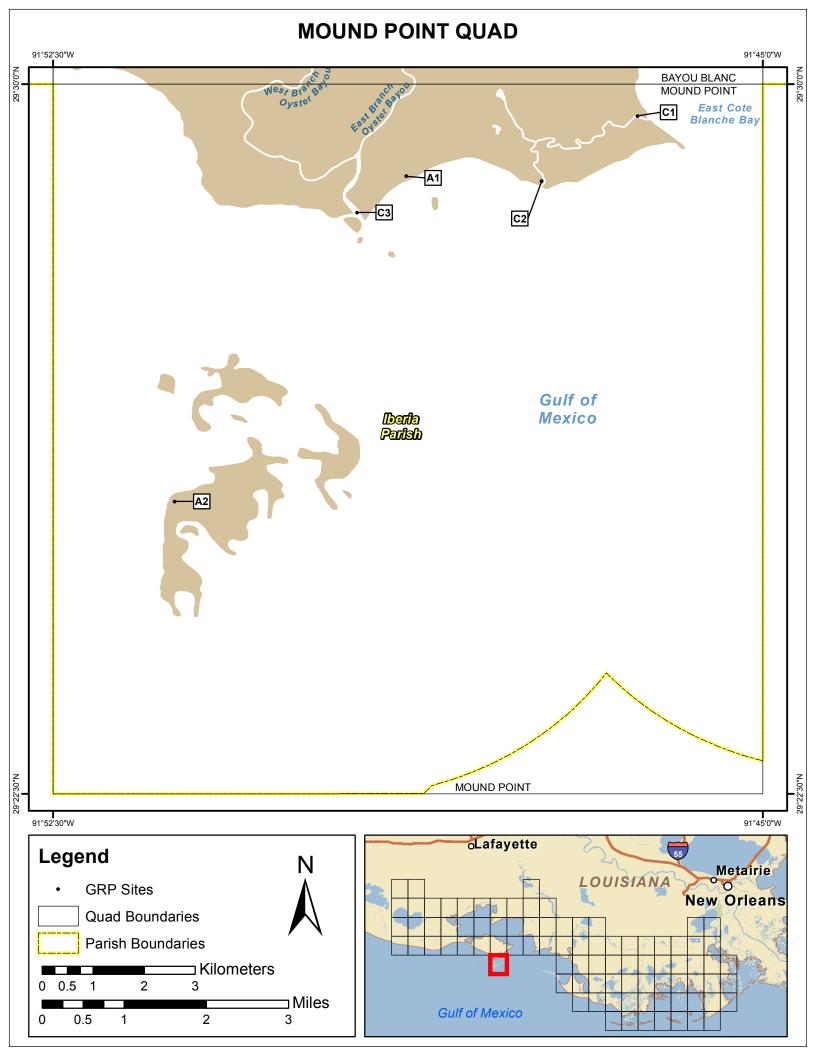
Site Information: A1	Location Information
Name: East Location Canal	Parish: Iberia
	Quad Name: Lake Point
Priority: A	Quad Number: 2909127
Site Alias: N/A	Mile Marker:
Site Description: State Refuge part of Marsh Island Refuge	Managed (Y/N)?: Y - Wildlife Refuge
Old Boodingsion Class Relage part of March Iolana Relage	Latitude: 29° 33′ 47.673″ N
	Longitude: 91° 43′ 14.270″ W
Response Cor	nsiderations
Site Strategy: Exclusion Booming	Site Strategy Comments:
Site Waterbody Type: Narrow Tidal Channel	
Current Wave Action: Currents <1 kt	
Waterbody Opening: < 500 ft	
Resources	At Risk
ESI Code: 10A	Resources At Risk Comments:
ESI Description 10A: Salt- and brackish-water marshes	Sensitive habitat
Contact Inf	ormation
Contact: LDWF	Special Contact:
Site Statistics	
Submitted By LDWF-DJ Garland and Cassidy Lejeune	State Submitter: LDWF/Lafourche Parish/LDEQ
Submit Date: 2013.04.16	State Comments:

Site Information: A2	Location Information
Name: Canal	Parish: Iberia
	Quad Name: Lake Point
Priority: A	Quad Number: 2909127
Site Alias: N/A	Mile Marker:
Site Description: State Refuge part of Marsh Island Refuge	Managed (Y/N)?: Y - Wildlife Refuge
Old Bossiphoni Clare Horage part of major lolaria Horage	Latitude: 29° 33′ 46.820″ N
	Longitude: 91° 44′ 15.257" W
Response Cor	nsiderations
Site Strategy: Exclusion Booming	Site Strategy Comments:
Site Waterbody Type: Narrow Tidal Channel	
Current Wave Action: Currents <1 kt	
Waterbody Opening: < 500 ft	
Resources	S At Risk
ESI Code: 10A	Resources At Risk Comments:
ESI Description 10A: Salt- and brackish-water marshes	Sensitive Habitat
Contact Inf	ormation
Contact: LDWF	Special Contact:
Site Sta	tistics
Submitted By DEQ-Shane Miller and Steve Lorio	State Submitter: DEQ-Shane Miller and Steve Lorio
Submit Date: 2013.04.16	State Comments: Sensitive Habitat

Site Information: C1	Location Information
Name: Lake Sand Terraces	Parish: Iberia
	Quad Name: Lake Point
Priority: C	Quad Number: 2909127
Site Alias: None	Mile Marker:
Site Description: State Refuge part of Marsh Island Refuge	Managed (Y/N)?: Y - Wildlife Refuge
One Description. Otate Notage part of Marsh Island Notage	Latitude: 29° 34' 27.266" N
	Longitude: 91° 44′ 50.312″ W
Response Cor	nsiderations
Site Strategy: Deferred Action	Site Strategy Comments:
Site Waterbody Type: Entrance to Bays, etc	
Current Wave Action: Breaking Waves >1.5 ft	
Waterbody Opening: 1000-1500 ft	
Resources	At Risk
ESI Code: 10A	Resources At Risk Comments:
ESI Description 10A: Salt- and brackish-water marshes	Tern, gull, and skimmer nesting area / Marshland and fisheries
Contact Inf	ormation
Contact: LDWF	Special Contact:
Site State	tistics
Submitted By Prescott Marshall	State Submitter: DEQ/Iberia Parish/LDWF/DNR/CPRA
Submit Date: 2012.09.12	State Comments: Agencies concur with point

Location Information	
Parish: Iberia	
Quad Name: Lake Point	
Quad Number: 2909127	
Mile Marker:	
Managed (Y/N)?: Y - Wildlife Refuge	
Latitude: 29° 34′ 03.465″ N	
Longitude: 91° 44′ 24.156″ W	
Response Considerations	
Site Strategy Comments:	
s At Risk	
Resources At Risk Comments:	
Sensitive Habitat / Marshland and fisheries	
Contact Information	
Special Contact:	
tistics	
State Submitter: DEQ/lberia Parish/LDWF/DNR/CPRA	
State Comments: Agencies concur with point	

Site Information: C3	Location Information
Name: Entrance to Hawkins Bayou from East Cote Blanche Bay	Parish: Iberia
Бау	Quad Name: Lake Point
Priority: C	Quad Number: 2909127
Site Alias: None	Mile Marker:
Site Description: State Refuge part of Marsh Island Refuge	Managed (Y/N)?: Y - Wildlife Refuge
Che 2000 phom Change Panto maior maior manage	Latitude: 29° 33′ 43.722″ N
	Longitude: 91° 44′ 04.766″ W
Response Cor	nsiderations
Site Strategy: Deflection Booming	Site Strategy Comments:
Site Waterbody Type: Narrow Tidal Channel	
Current Wave Action: Current >1 kt	
Waterbody Opening: < 500 ft	
Resources	At Risk
ESI Code: 10A	Resources At Risk Comments:
ESI Description 10A: Salt- and brackish-water marshes	Sensitive Habitat / Marshland and fisheries
Contact Inf	ormation
Contact: LDWF	Special Contact:
Site Sta	tistics
Submitted By Prescott Marshall	State Submitter: DEQ/Iberia Parish/LDWF/DNR/CPRA
Submit Date: 2012.09.12	State Comments: Agencies concur with point



Site Information: A1	Location Information
Name: Skimmer Colony	Parish: Iberia
	Quad Name: Mound Point
Priority: A	Quad Number: 2909134
Site Alias: None	Mile Marker:
Site Description: Sensitive Habitat	Managed (Y/N)?: Y - Wildlife Area
Old Bossilpholin Contains Flagma	Latitude: 29° 29' 01.670" N
	Longitude: 91° 48′ 46.090″ W
Response Cor	nsiderations
Site Strategy: Deferred Action	Site Strategy Comments:
Site Waterbody Type: Straight Coastline	
Current Wave Action: Breaking Waves >1.5 ft	
Waterbody Opening: Not Applicable	
Resources	At Risk
ESI Code: 6A/2A/7	Resources At Risk Comments:
ESI Description 6A: Gravel beaches / 2A: Exposed Wavecut Platform in clay / 7: Exposed tidal flats	Skimmer Colony
Contact Information	
Contact: N/A	Special Contact:
Site State	tistics
Submitted By LDWF-DJ Garland and Cassidy Lejeune	State Submitter: LDWF/Lafourche Parish
Submit Date: 2013.04.16	State Comments:

Site Information: A2	Location Information
Name: Shell Keys National Wildlife Refuge	Parish: Iberia
	Quad Name: Mound Point
Priority: A	Quad Number: 2909134
Site Alias: N/A	Mile Marker:
Site Description: State Refuge part of National Wildlife	Managed (Y/N)?: Y - Wildlife Refuge
Refuge	Latitude: 29° 25′ 35.502″ N
	Longitude: 91° 51′ 12.870″ W
Response Cor	nsiderations
Site Strategy: Deferred Action	Site Strategy Comments:
Site Waterbody Type: Straight Coastline	
Current Wave Action: Breaking Waves >1.5 ft	
Waterbody Opening: Not Applicable	
Resources	At Risk
ESI Code: 10A	Resources At Risk Comments:
ESI Description 10A: Salt- and brackish-water marshes	Sensitive habitat - exposed reef system - large bird loafing area
Contact Information	
Contact: USFWS	Special Contact:
Site State	tistics
Submitted By LDWF-DJ Garland and Cassidy Lejeune	State Submitter: LDWF/Lafourche Parish
Submit Date: 2013.04.16	State Comments:

Location Information	
Parish: Iberia	
Quad Name: Mound Point	
Quad Number: 2909134	
Mile Marker:	
Managed (Y/N)?: Y - Wildlife Refuge	
Latitude: 29° 29' 39.932" N	
Longitude: 91° 46′ 19.282″ W	
Response Considerations	
Site Strategy Comments:	
s At Risk	
Resources At Risk Comments:	
Sensitive habitat - inlet to prime waterfowl habitat / Marshland and fisheries	
ormation	
Special Contact:	
tistics	
State Submitter: DEQ/Iberia Parish/LDWF/DNR/CPRA	
State Comments: Agencies concur with point	

Location Information	
Parish: Iberia	
Quad Name: Mound Point	
Quad Number: 2909134	
Mile Marker:	
Managed (Y/N)?: Y - Wildlife Refuge	
Latitude: 29° 28′ 58.546″ N	
Longitude: 91° 47′ 20.076″ W	
nsiderations	
Site Strategy Comments:	
Resources At Risk	
Resources At Risk Comments:	
Sensitive habitat - inlet to prime waterfowl habitat / Marshland and fisheries	
ormation	
Special Contact:	
tistics	
State Submitter: DEQ/Iberia Parish/LDWF/DNR/CPRA	
State Comments: Agencies concur with point	

Location Information Parish: Iberia Quad Name: Mound Point Quad Number: 2909134 Mile Marker: Managed (Y/N)?: Y - Wildlife Refuge Latitude: 29° 28' 38.741" N	
Quad Name: Mound Point Quad Number: 2909134 Mile Marker: Managed (Y/N)?: Y - Wildlife Refuge	
Quad Number: 2909134 Mile Marker: Managed (Y/N)?: Y - Wildlife Refuge	
Mile Marker: Managed (Y/N)?: Y - Wildlife Refuge	
Managed (Y/N)?: Y - Wildlife Refuge	
Latitude: 29° 28' 38.741" N	
Longitude: 91° 49' 17.215" W	
siderations	
Site Strategy Comments:	
Resources At Risk	
Resources At Risk Comments:	
Sensitive habitat - inlet to prime waterfowl habitat / Marshland and fisheries	
Contact Information	
Special Contact:	
istics	
State Submitter: DEQ/Iberia Parish/LDWF/DNR/CPRA	
State Comments: Agencies concur with point	